


# NARRANDERA AMPOL

# **SITE 36227 NEWELL HWY, NARRANDERA NSW 2700**

PREPARED FOR

AMPOL 08 DEC 2021 **REVISION: A** 












NARRANDERA AMPOL | NEWELL HIGHWAY NSW - SITE 36227 PREPARED BY URBIS FOR AMPOL



NEW

**EXISTING (EAST)** 






NARRANDERA AMPOL | NEWELL HIGHWAY NSW - SITE 36227 PREPARED BY URBIS FOR AMPOL

### EXIBITION COPY NOT FOR REPRODUCTION OR DISTRIBUTION SUBMISSIONS CLOSE 11 FEBRUARY 2022.

PROJECT: NARRANDERA DATE: 08.12.2021 PAGE: 3 OF 9 REV: A SCALE:NTS



# EXISTING


NEW





NARRANDERA AMPOL | NEWELL HIGHWAY NSW - SITE 36227 PREPARED BY URBIS FOR AMPOL

PROJECT: NARRANDERA DATE: 08.12.2021 PAGE: 4 OF 9 REV: A SCALE:NTS



## EXISTING

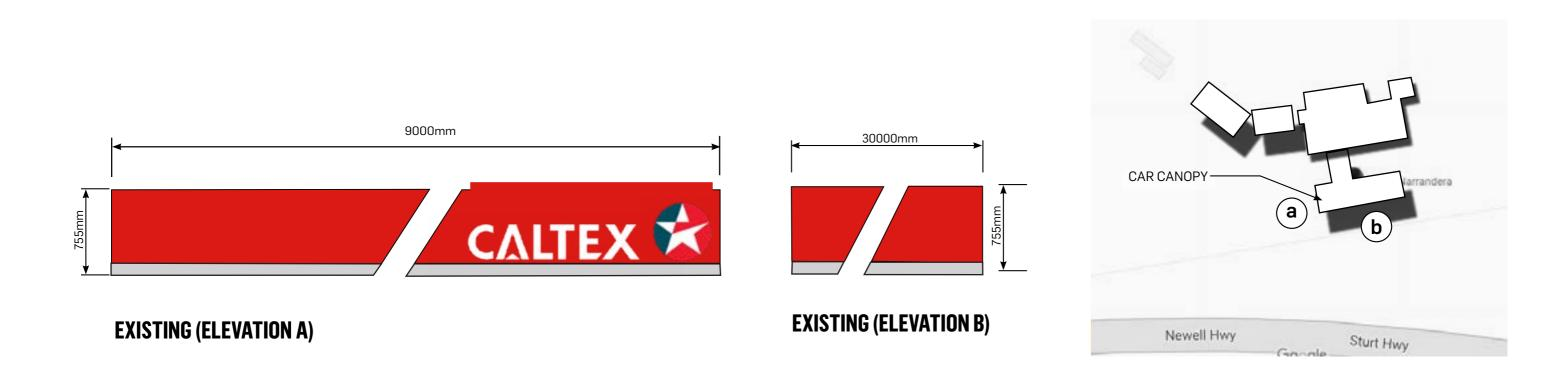
NEW






NARRANDERA AMPOL | NEWELL HIGHWAY NSW - SITE 36227 PREPARED BY URBIS FOR AMPOL

PROJECT: NARRANDERA DATE: 08.12.2021 PAGE: 5 OF 9 REV: A SCALE:NTS



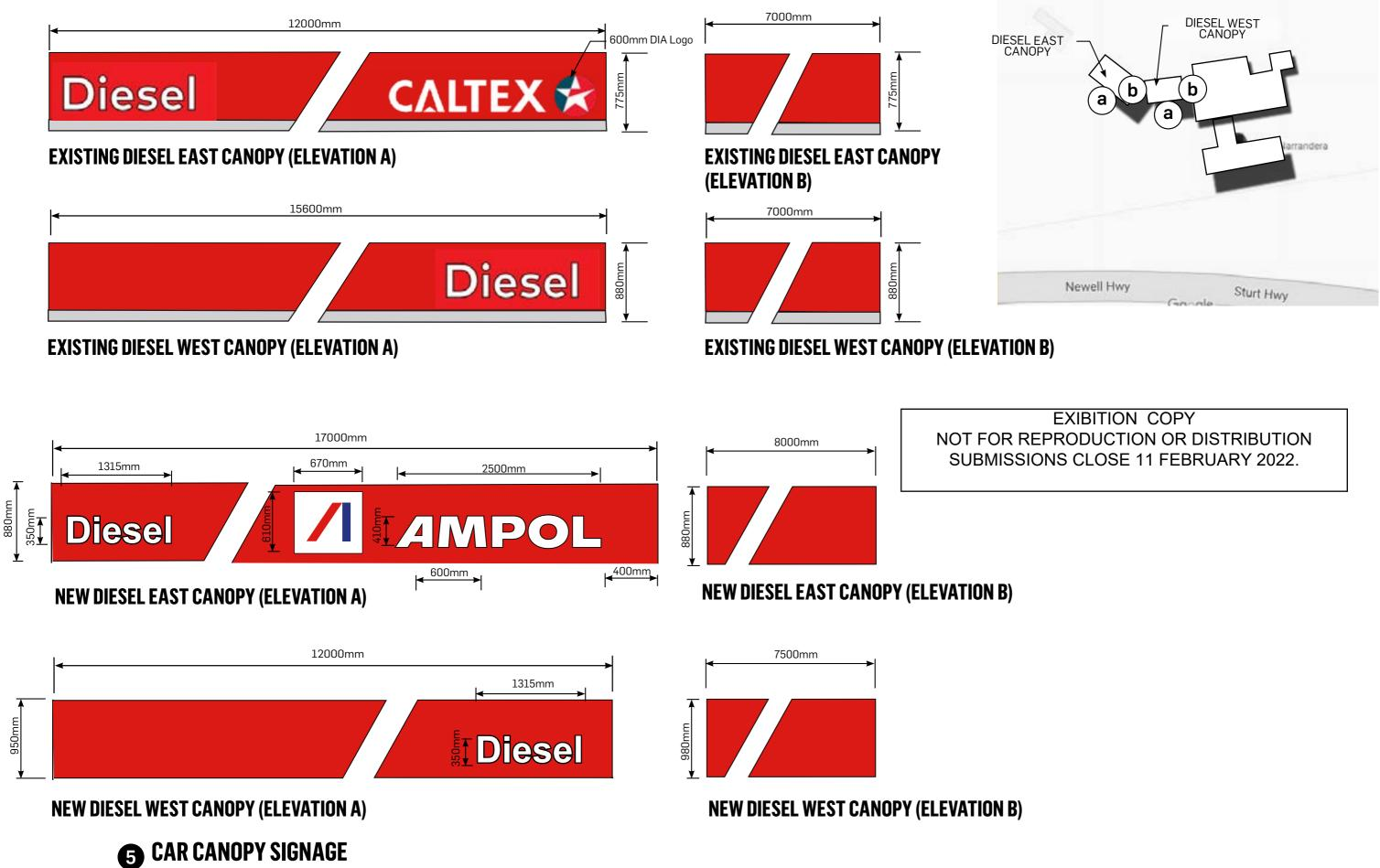


# **G** CAR CANOPY SIGNAGE



NARRANDERA AMPOL | NEWELL HIGHWAY NSW - SITE 36227 PREPARED BY URBIS FOR AMPOL

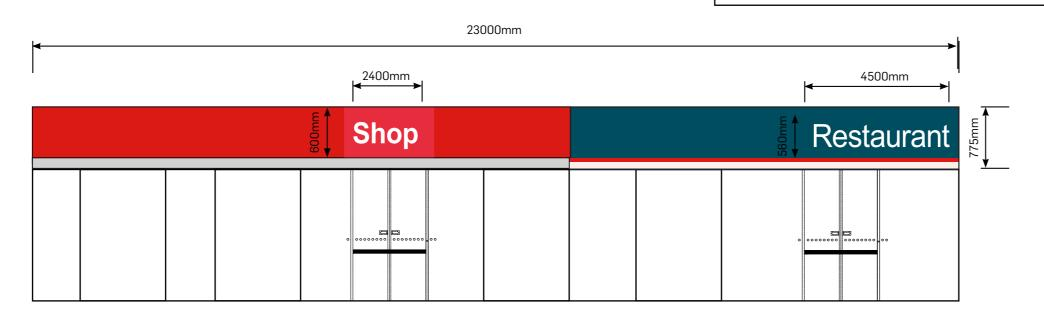
PROJECT: NARRANDERA DATE: 08.12.2021 PAGE: 6 OF 9 REV: A SCALE:NTS



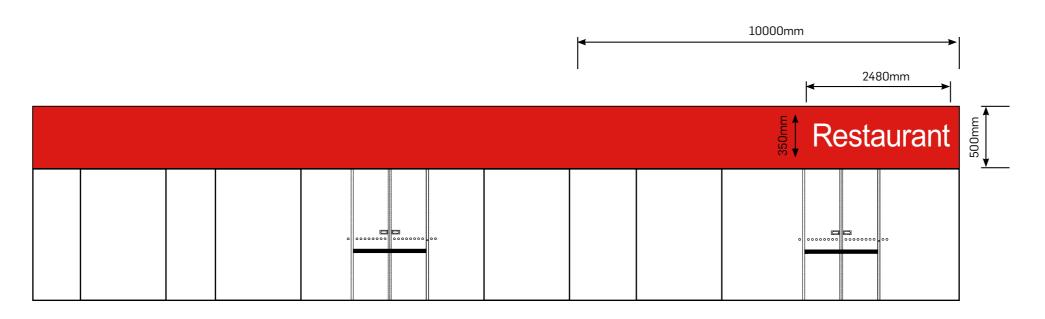
NARRANDERA AMPOL | NEWELL HIGHWAY NSW - SITE 36227 PREPARED BY URBIS FOR AMPOL

URBIS

PROJECT: NARRANDERA DATE: 08.12.2021 PAGE: 7 OF 9 REV: A SCALE:NTS



# EXISTING



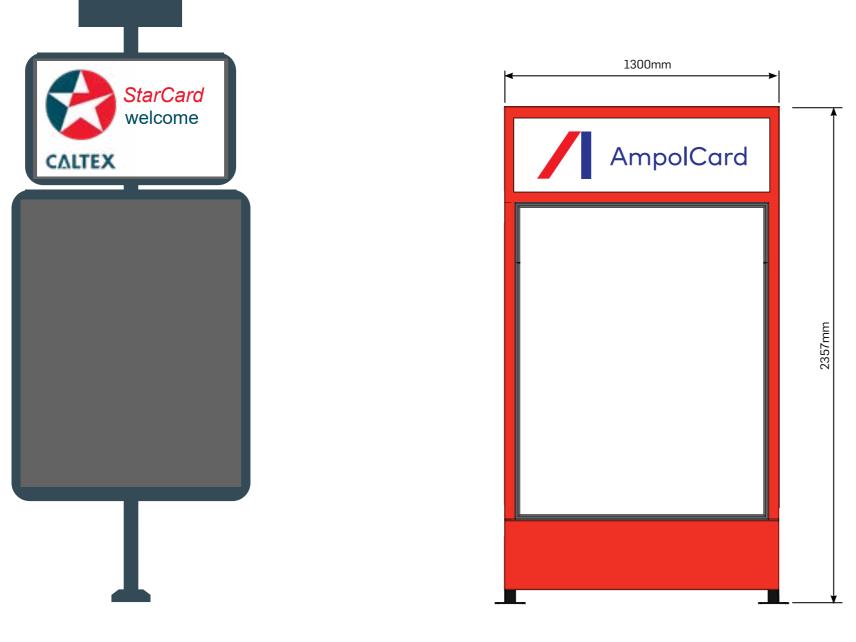
NEW

# **6** SHOPFRONT SIGNAGE



NARRANDERA AMPOL | NEWELL HIGHWAY NSW - SITE 36227 PREPARED BY URBIS FOR AMPOL

PROJECT: NARRANDERA DATE: 08.12.2021 PAGE: 8 OF 9 REV: A SCALE:NTS



EXISTING

NEW

# **PROMO BOARD**



NARRANDERA AMPOL | NEWELL HIGHWAY NSW - SITE 36227 PREPARED BY URBIS FOR AMPOL

PROJECT: NARRANDERA DATE: 08.12.2021 PAGE: 9 OF 9 REV: A SCALE:NTS