

APPENDIX C

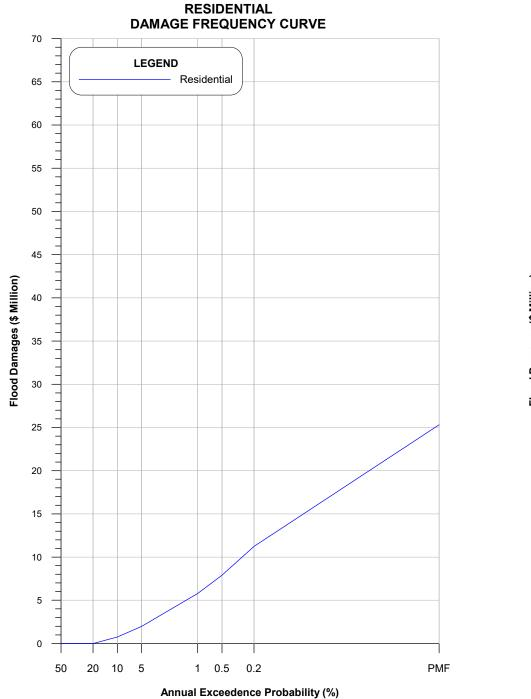
FLOOD DAMAGES

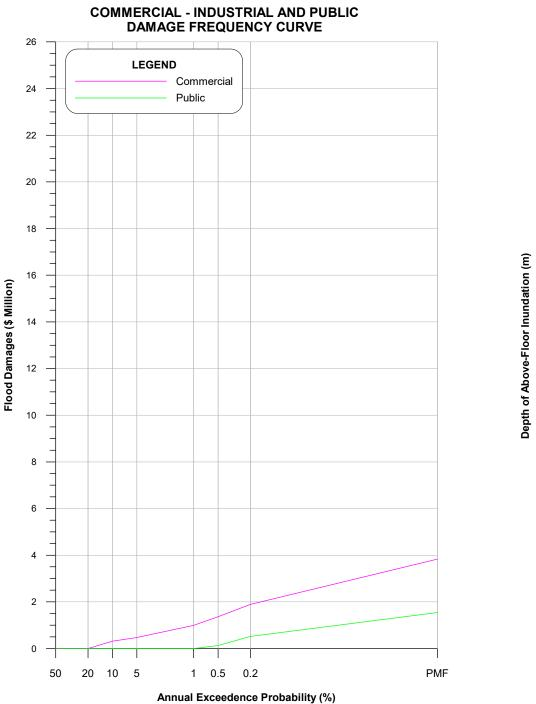
LIST OF FIGURES (APPENDIX C)

C8.1 Damage - Frequency Curves and Cumulative Flooded Properties versus Depth of Inundation Diagram – 1% AEP Murrumbidgee River Flood (Nominal Flood Levels Case)

- C8.2 Damage Frequency Curves and Cumulative Flooded Properties versus Depth of Inundation Diagram 1% AEP Murrumbidgee River Flood (Freeboard Allowance Case)
- Damage Frequency Curves and Cumulative Flooded Properties versus Depth of Inundation Diagram 1% AEP Local Catchment Flood (Nominal Flood Levels Case) C8.3
- Damage Frequency Curves and Cumulative Flooded Properties versus Depth of Inundation Diagram 1% AEP Local Catchment Flood (Freeboard Allowance Case) C8.4

Review of the Narrandera Floodplain Risk Management Study and Plan







NOTE:

CUMULATIVE FLOODED PROPERTIES VERSUS DEPTH OF INUNDATION DIAGRAM - 1% AEP

2.2

2.1

2

1.9

1.8

1.7

1.6

1.5

1.4

1.3

1.2

1.1

1

0.9

0.8

0.7

0.6

0.5

0.4

0.3

0.2

0.1

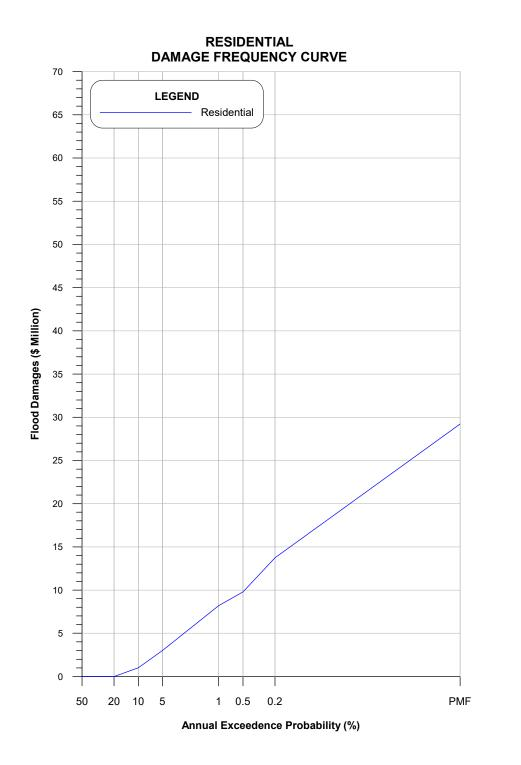
0

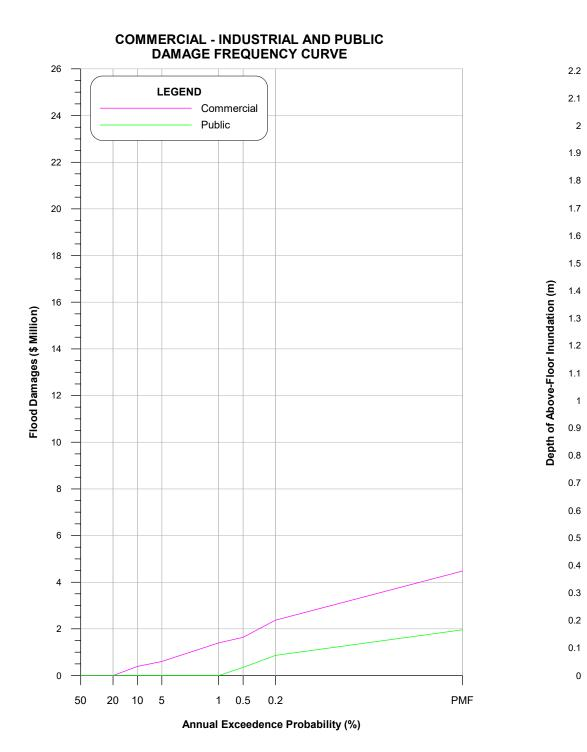
0



RISK MANAGEMENT STUDY AND PLAN Figure C8.1 ERTIES VERSUS DEPTH OF INUNDATION DIAGRAM

REVIEW OF THE NARRANDERA FLOODPLAIN

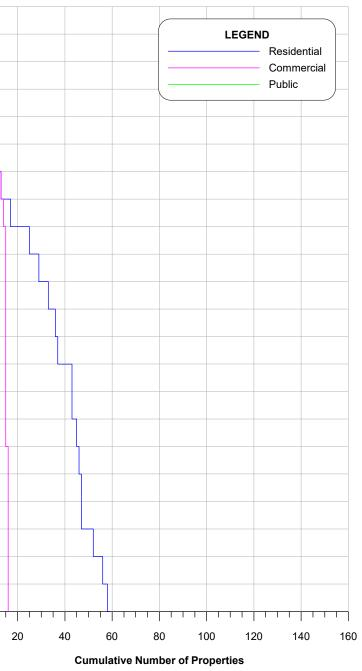




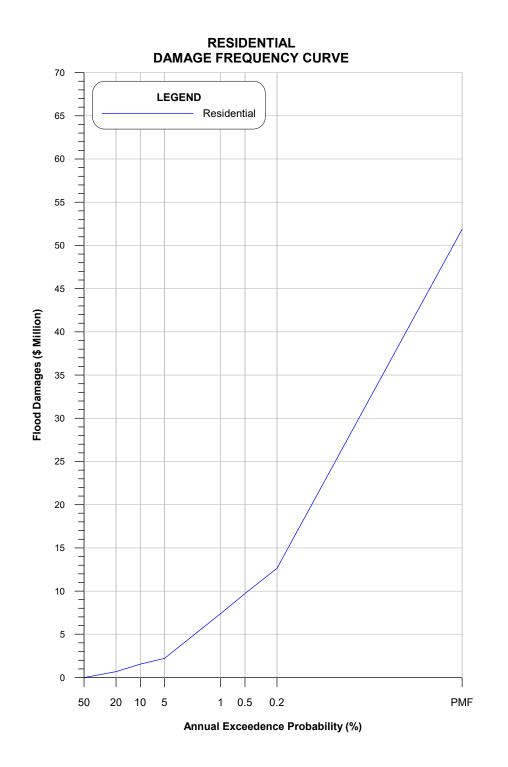


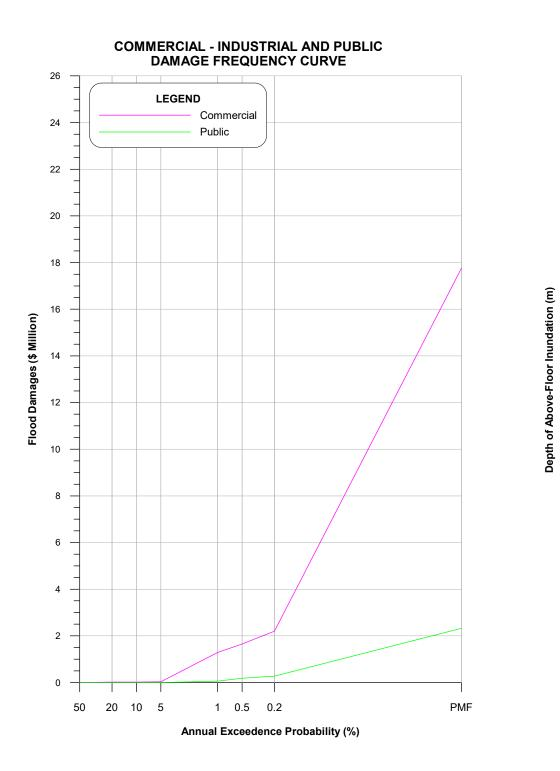
0

CUMULATIVE FLOODED PROPERTIES VERSUS **DEPTH OF INUNDATION DIAGRAM - 1% AEP**



REVIEW OF THE NARRANDERA FLOODPLAIN RISK MANAGEMENT STUDY AND PLAN Figure C8.2







CUMULATIVE FLOODED PROPERTIES VERSUS **DEPTH OF INUNDATION DIAGRAM - 1% AEP**

2.2

2.1

2

1.9

1.8

1.7

1.6

1.5

1.4

1.3

1.2

1.1

1

0.9

0.8

0.7

0.6

0.5

0.4

0.3

0.2

0.1

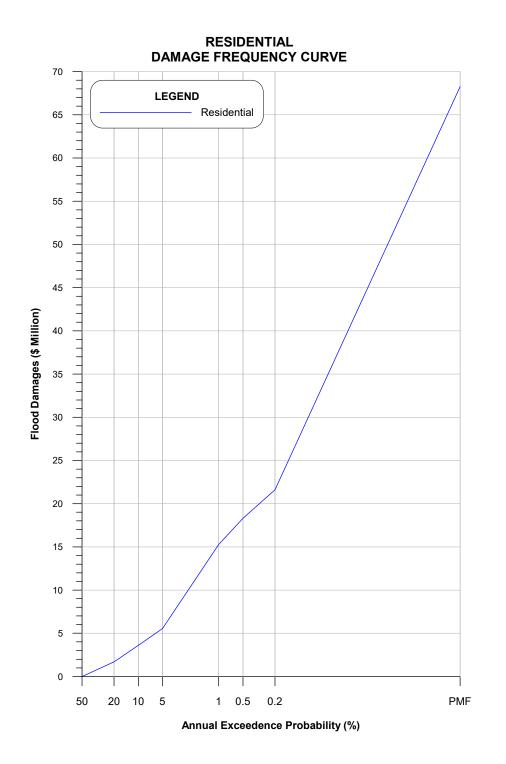
0

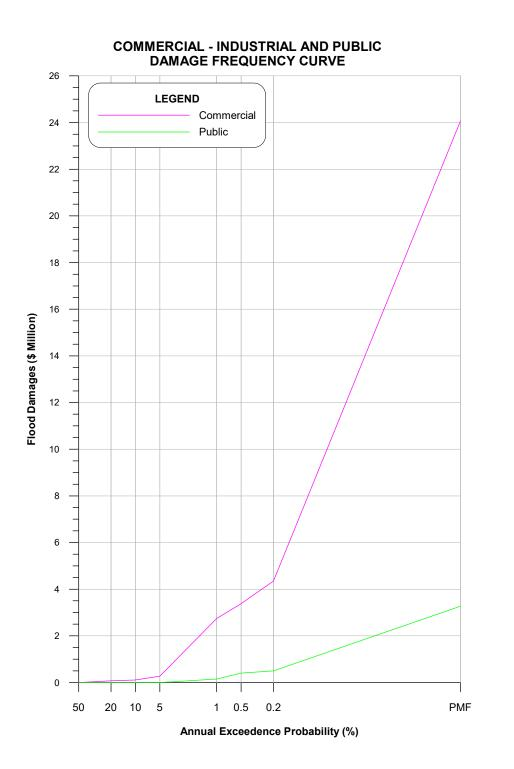
0

Floor



REVIEW OF THE NARRANDERA FLOODPLAIN RISK MANAGEMENT STUDY AND PLAN Figure C8.3







CUMULATIVE FLOODED PROPERTIES VERSUS **DEPTH OF INUNDATION DIAGRAM - 1% AEP**

2.2

2.1

2

1.9

1.8

1.7

1.6

1.5

1.4

1.3

1.2

1.1

1

0.9

0.8

0.7

0.6

0.5

0.4

0.3

0.2

0.1

0

0

Ē

Inundation

-Floor

n of Above-

Depth



REVIEW OF THE NARRANDERA FLOODPLAIN RISK MANAGEMENT STUDY AND PLAN Figure C8.4

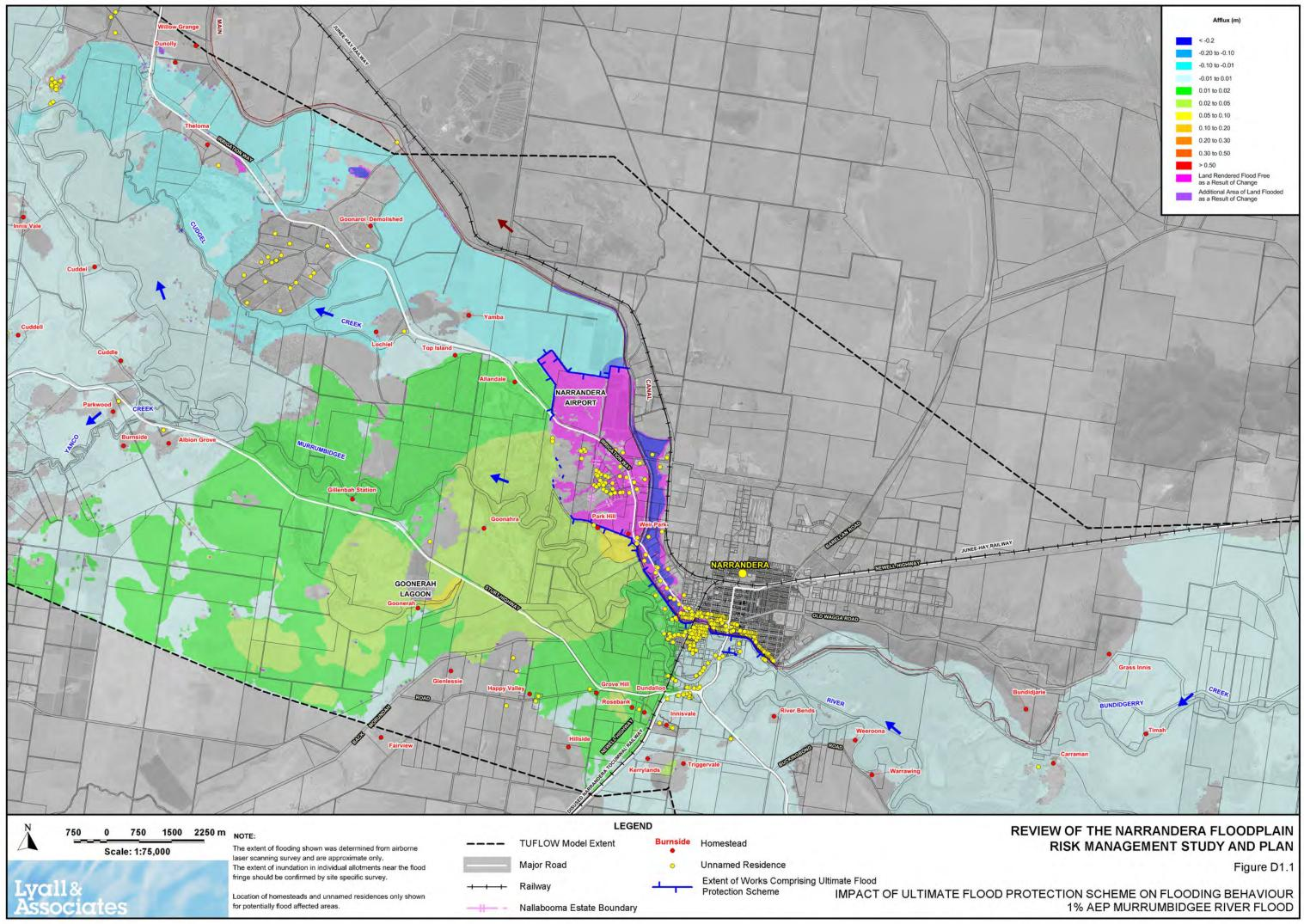
APPENDIX D

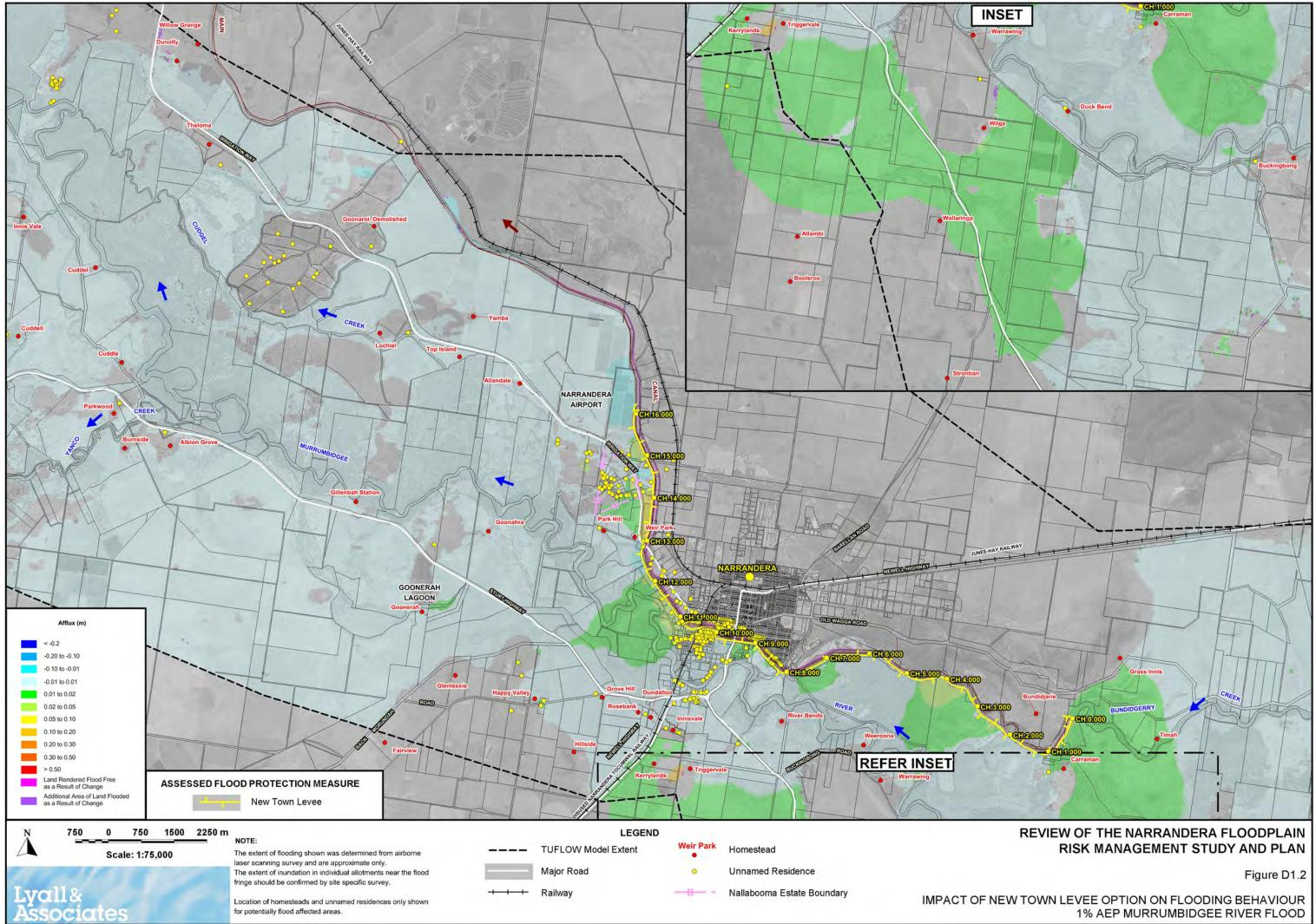
ASSESSED FLOOD MODIFICATION MEASURES

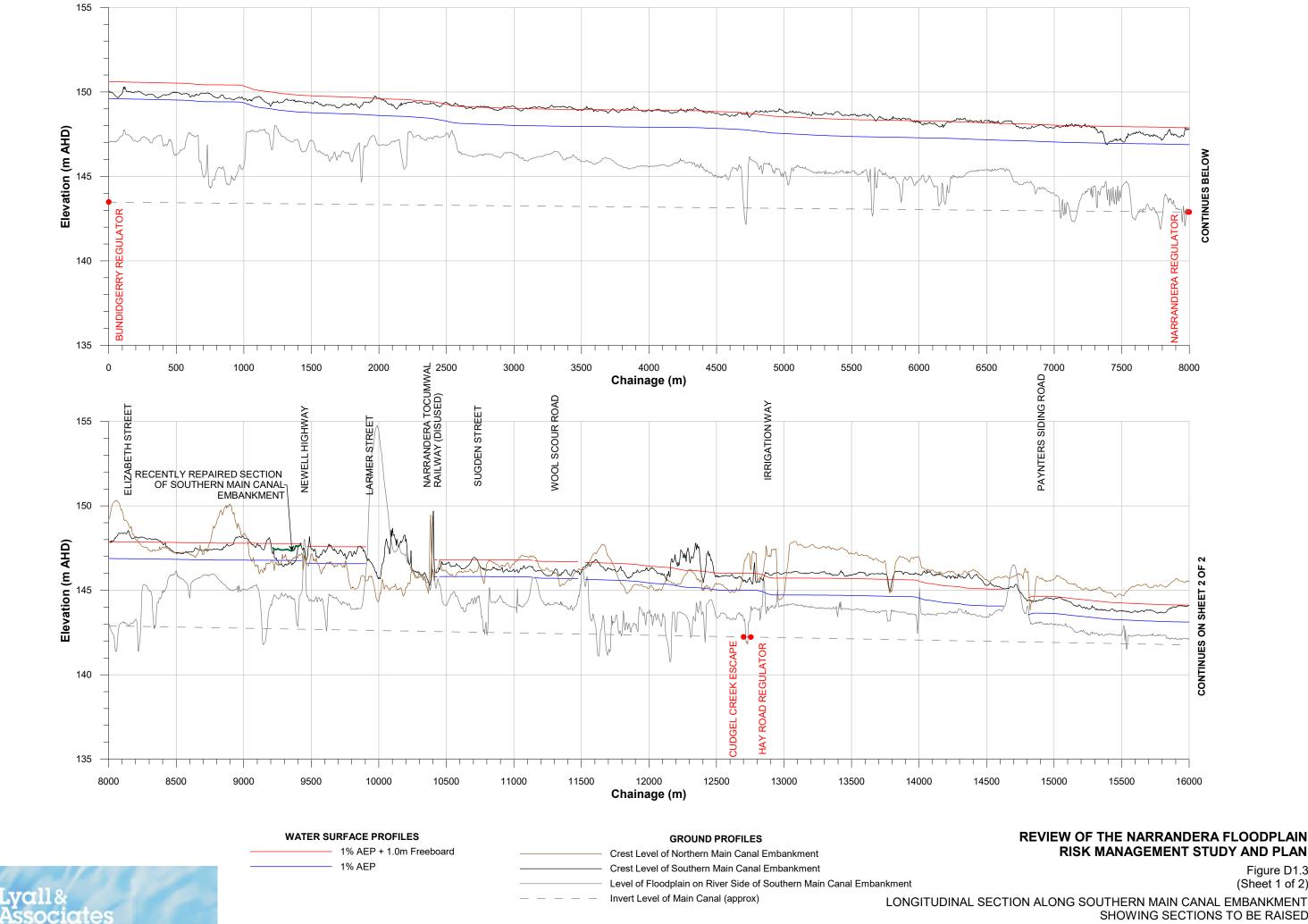
LIST OF FIGURES (APPENDIX D)

- Impact of Ultimate Flood Protection Scheme on Flooding Behaviour 1% AEP Murrumbidgee River Flood D1.1
- Impact of New Town Levee Option on Flooding Behaviour 1% AEP Murrumbidgee River Flood D1.2
- Longitudinal Section along Southern Main Canal Embankment Showing Sections to be Raised (2 Sheets) D1.3
- Impact of Southern Main Canal Embankment Upgrade Option on Flooding Behaviour 1% AEP Murrumbidgee River Flood D1.4
- Longitudinal Section along Narrandera Airport Levee Showing Sections to be Raised D1.5
- Impact of Narrandera Airport Levee Replacement Option on Flooding Behaviour 1% AEP Murrumbidgee River Flood D1.6
- Impact of Narrandera Airport Levee Replacement and Irrigation Way Upgrade Options on Flooding Behaviour 1% AEP Murrumbidgee River Flood D1.7
- D1.8 Impact of Narrandera Airport Levee Replacement and New Airport Link Road (Paynters Siding Road) Options on Flooding Behaviour - 1% AEP Murrumbidgee River Flood
- D1.9 Impact of Narrandera Airport Levee Replacement and Weir Park Road Levee Options on Flooding Behaviour - 1% AEP Murrumbidgee River Flood
- D1.10 Impact of Narrandera Airport and Nallabooma Estate Ring Levee Option on Flooding Behaviour 1% AEP Murrumbidgee River Flood
- D1.11 Impact of Old Brewery Road Upgrade on Flooding Behaviour – 1% AEP Murrumbidgee River Flood
- D1.12 Impact of Town Siphon Works on Flooding Behaviour 1% AEP Local Catchment Flood
- D1.13 Impact of Woolscour Road Siphon Works (Option 1) on Flooding Behaviour 1% AEP Local Catchment Flood
- Impact of Woolscour Road Siphon Works (Option 2) on Flooding Behaviour 1% AEP Local Catchment Flood D1.14
- D1.15 Impact of Detention Basin Strategy (Option 1) on Flooding Behaviour 1% AEP Local Catchment Flood
- D1.16 Impact of Detention Basin Strategy (Option 2) on Flooding Behaviour 1% AEP Local Catchment Flood
- D1.17 Impact of Detention Basin Strategy (Option 3) on Flooding Behaviour 1% AEP Local Catchment Flood
- D1.18 Extent of Flood Planning Area Pre- and Post-Detention Basin Strategy (Option2) Conditions

Review of the Narrandera Floodplain Risk Management Study and Plan

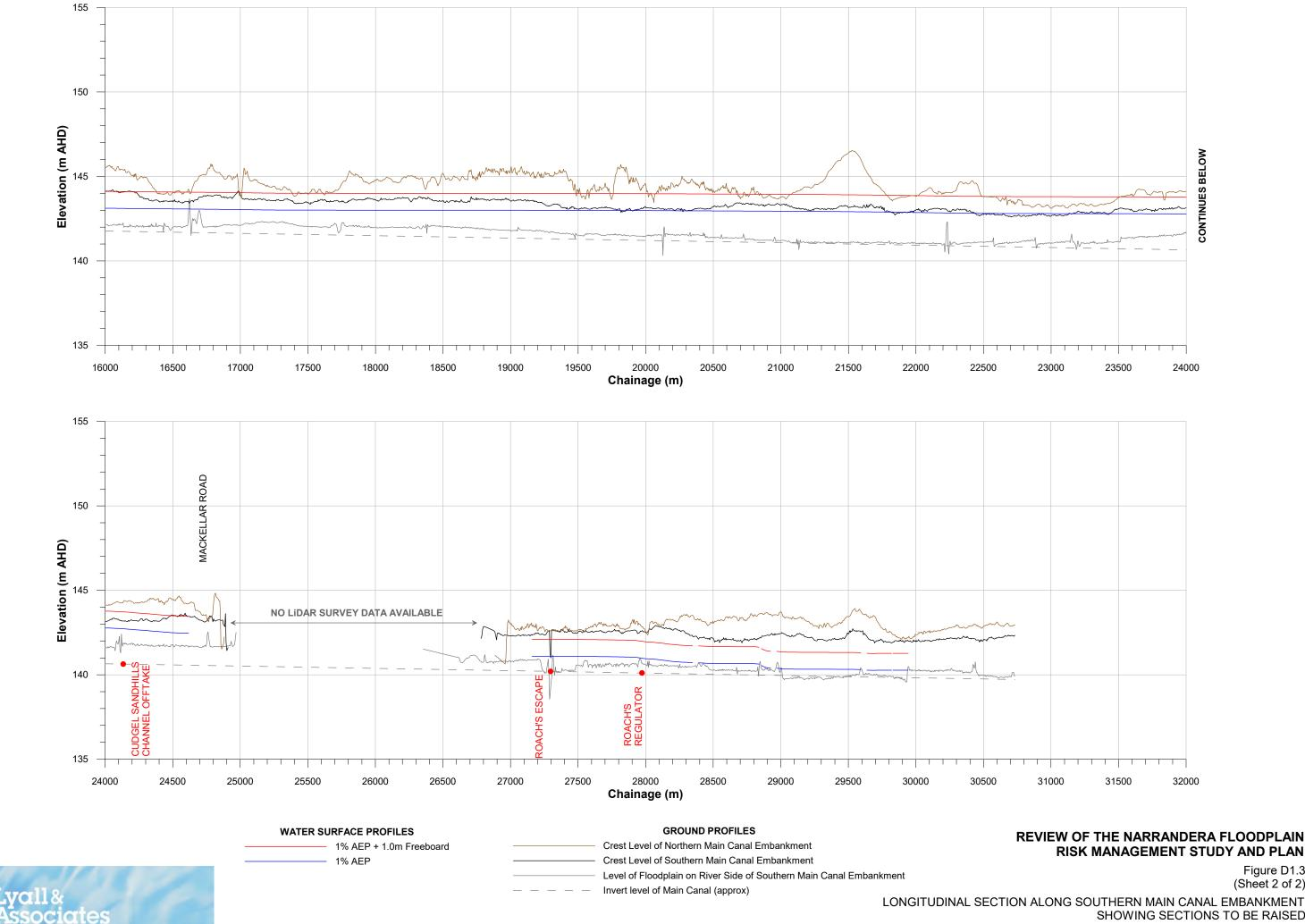






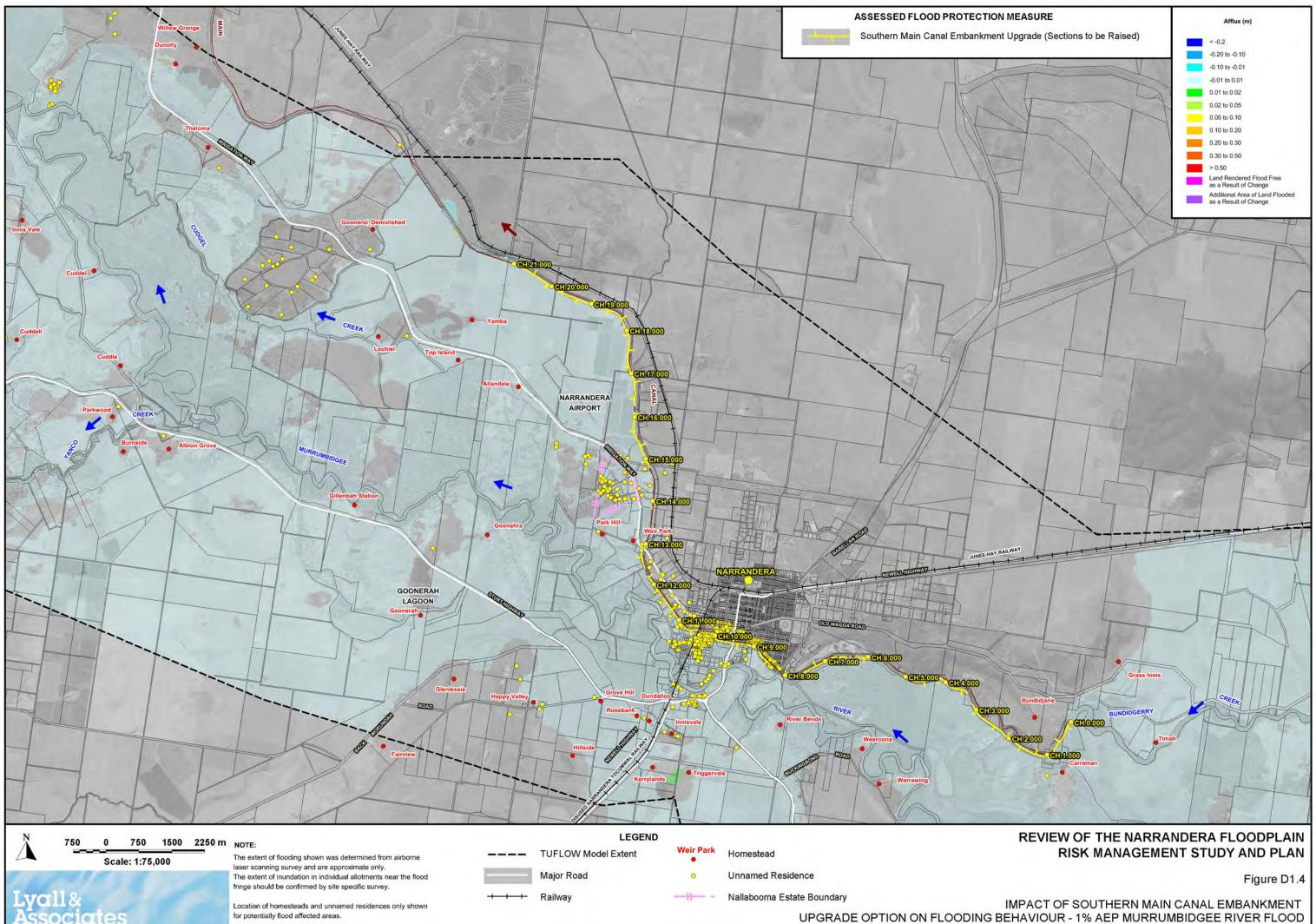
REVIEW OF THE NARRANDERA FLOODPLAIN RISK MANAGEMENT STUDY AND PLAN

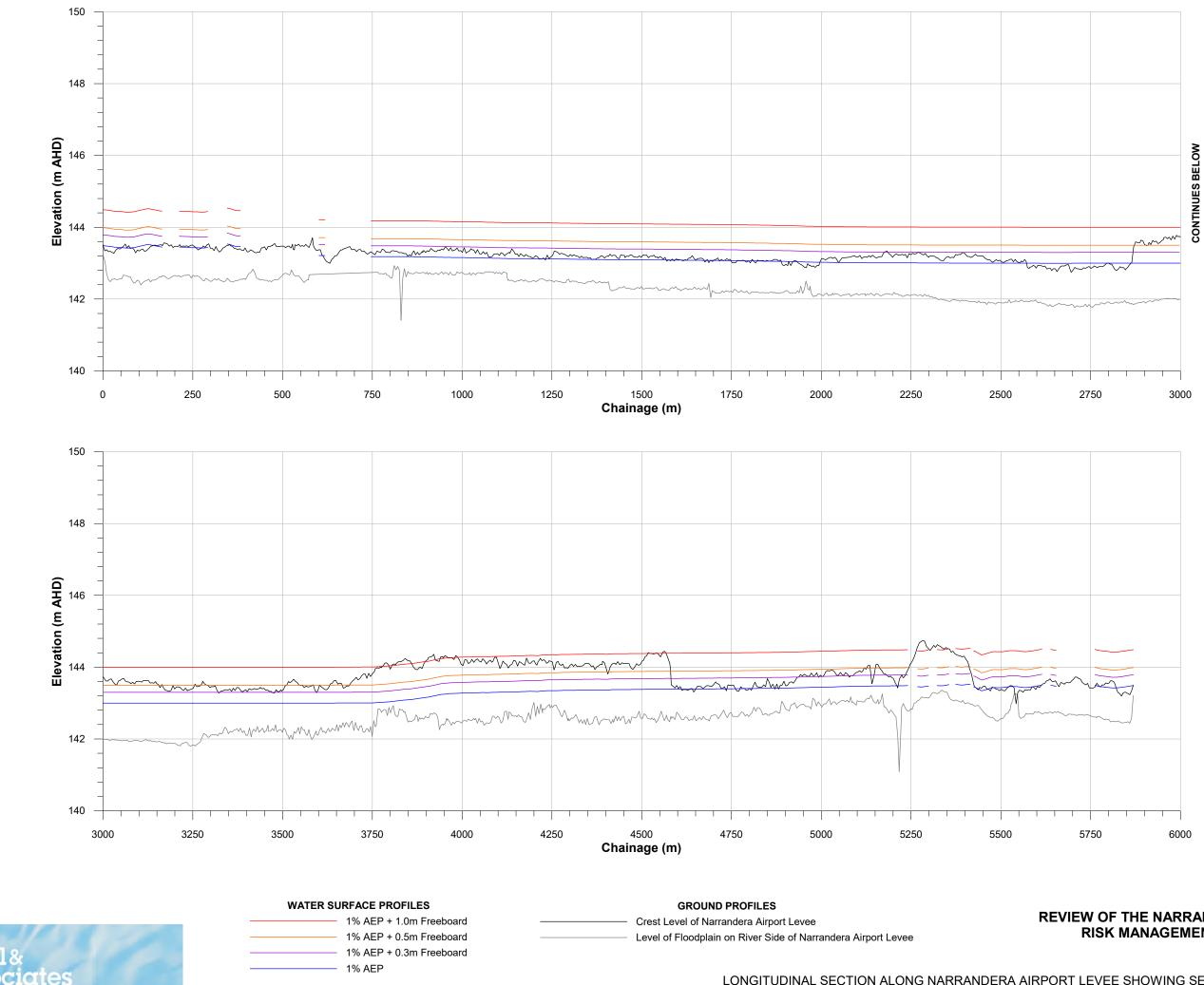
Figure D1.3 (Sheet 1 of 2) SHOWING SECTIONS TO BE RAISED



REVIEW OF THE NARRANDERA FLOODPLAIN RISK MANAGEMENT STUDY AND PLAN

Figure D1.3 (Sheet 2 of 2) SHOWING SECTIONS TO BE RAISED

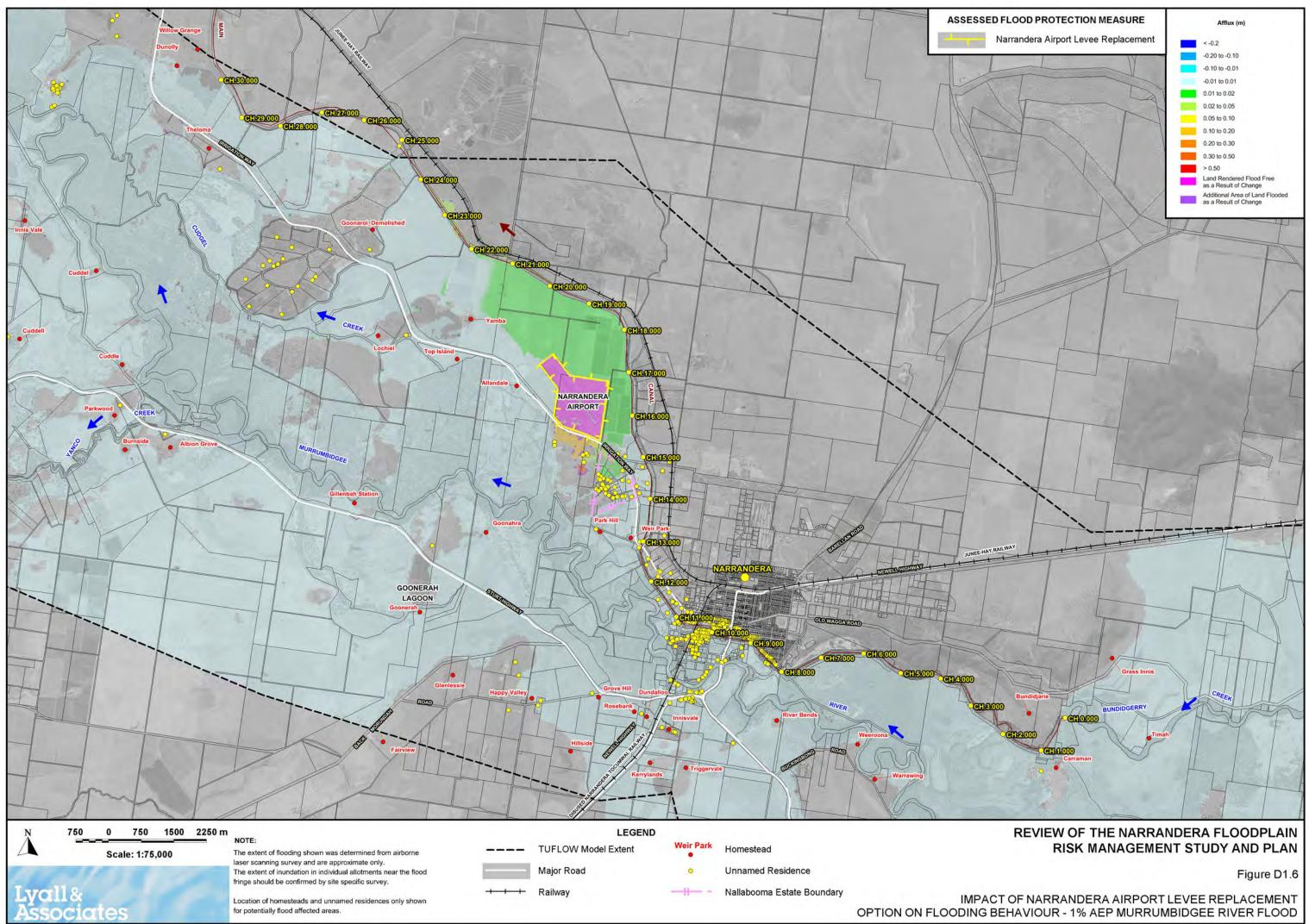


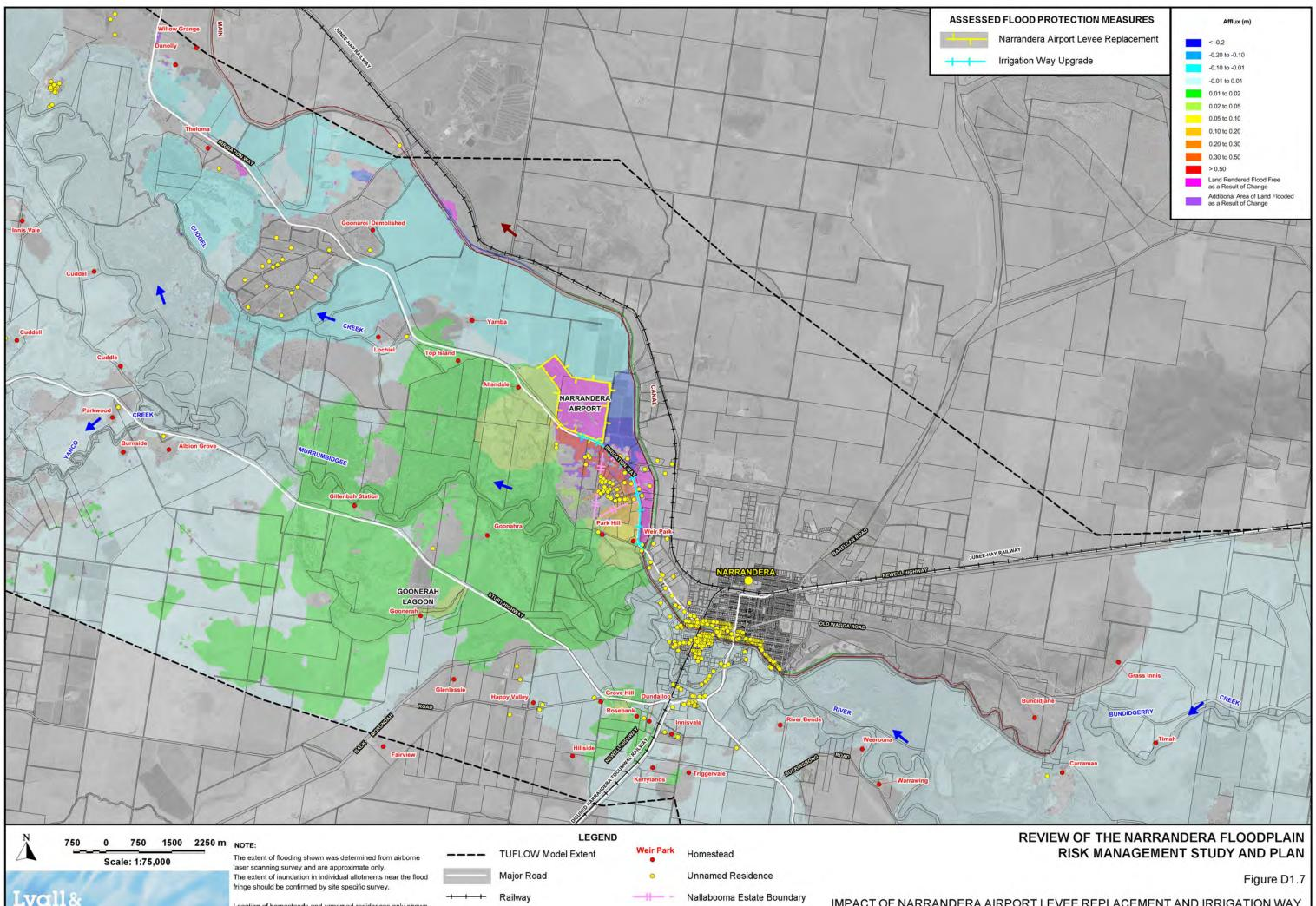


Val

LONGITUDINAL SECTION ALONG NARRANDERA AIRPORT LEVEE SHOWING SECTIONS TO BE RAISED

REVIEW OF THE NARRANDERA FLOODPLAIN RISK MANAGEMENT STUDY AND PLAN Figure D1.5



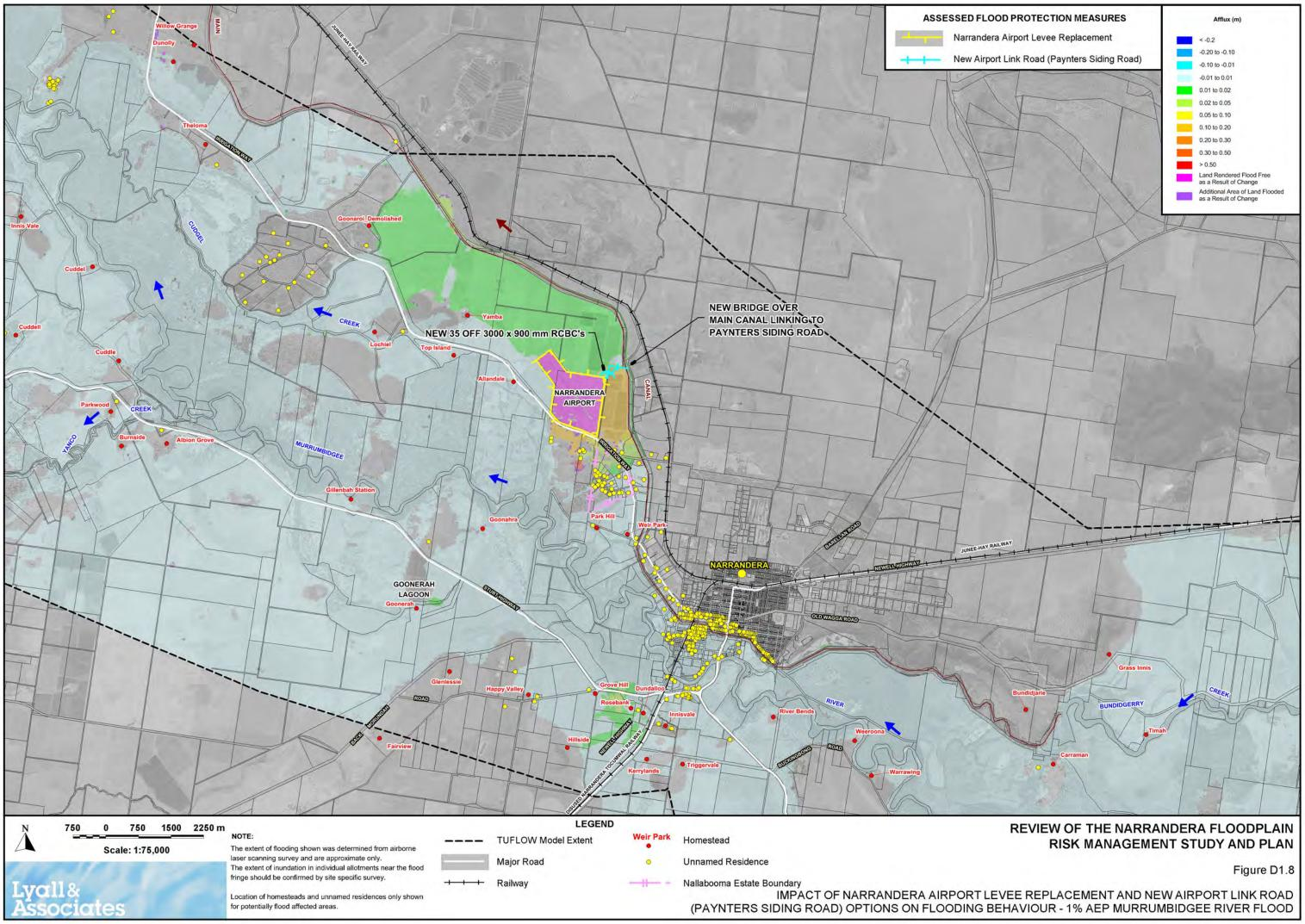


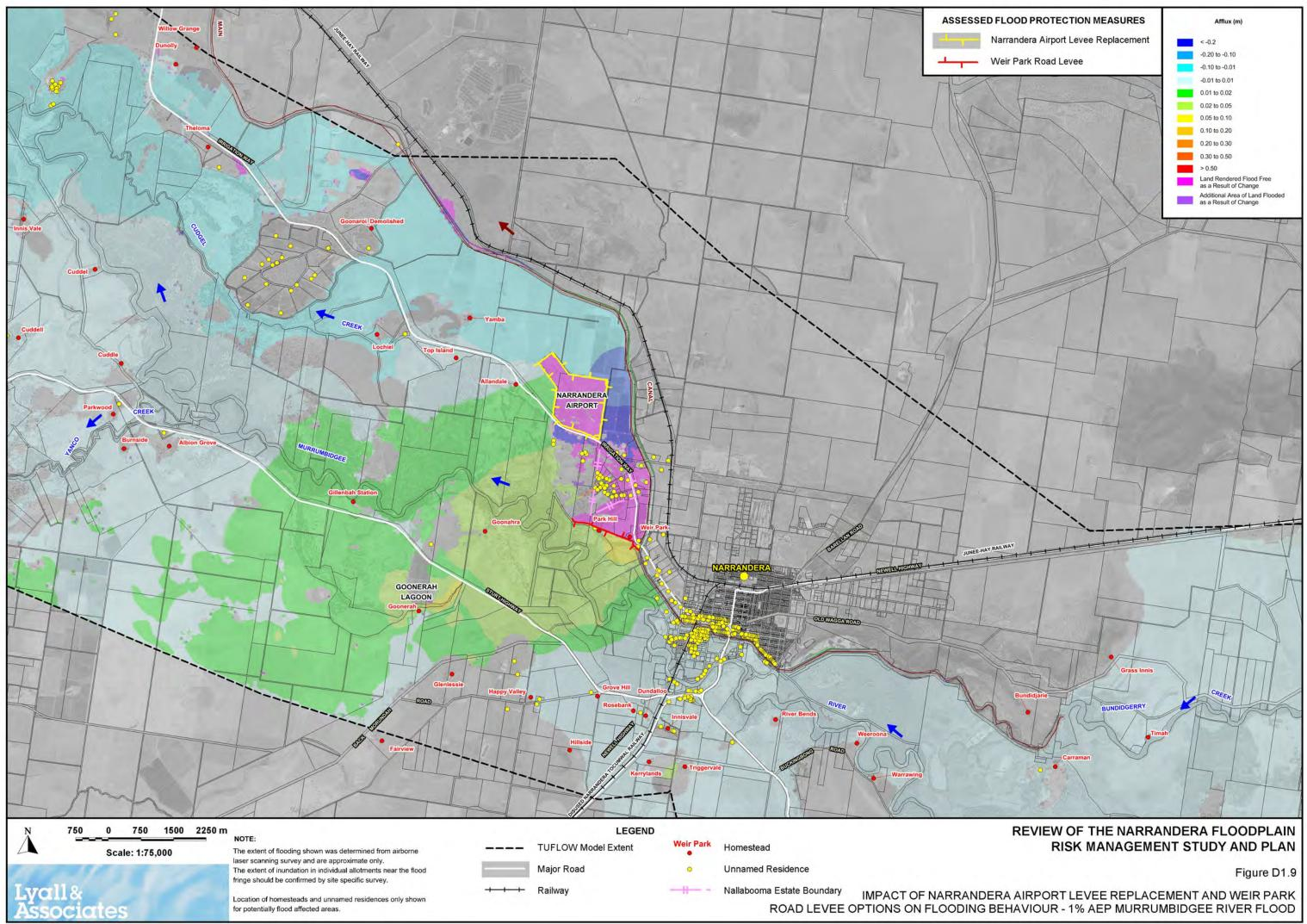
Location of homesteads and unnamed residences only shown for potentially flood affected areas.

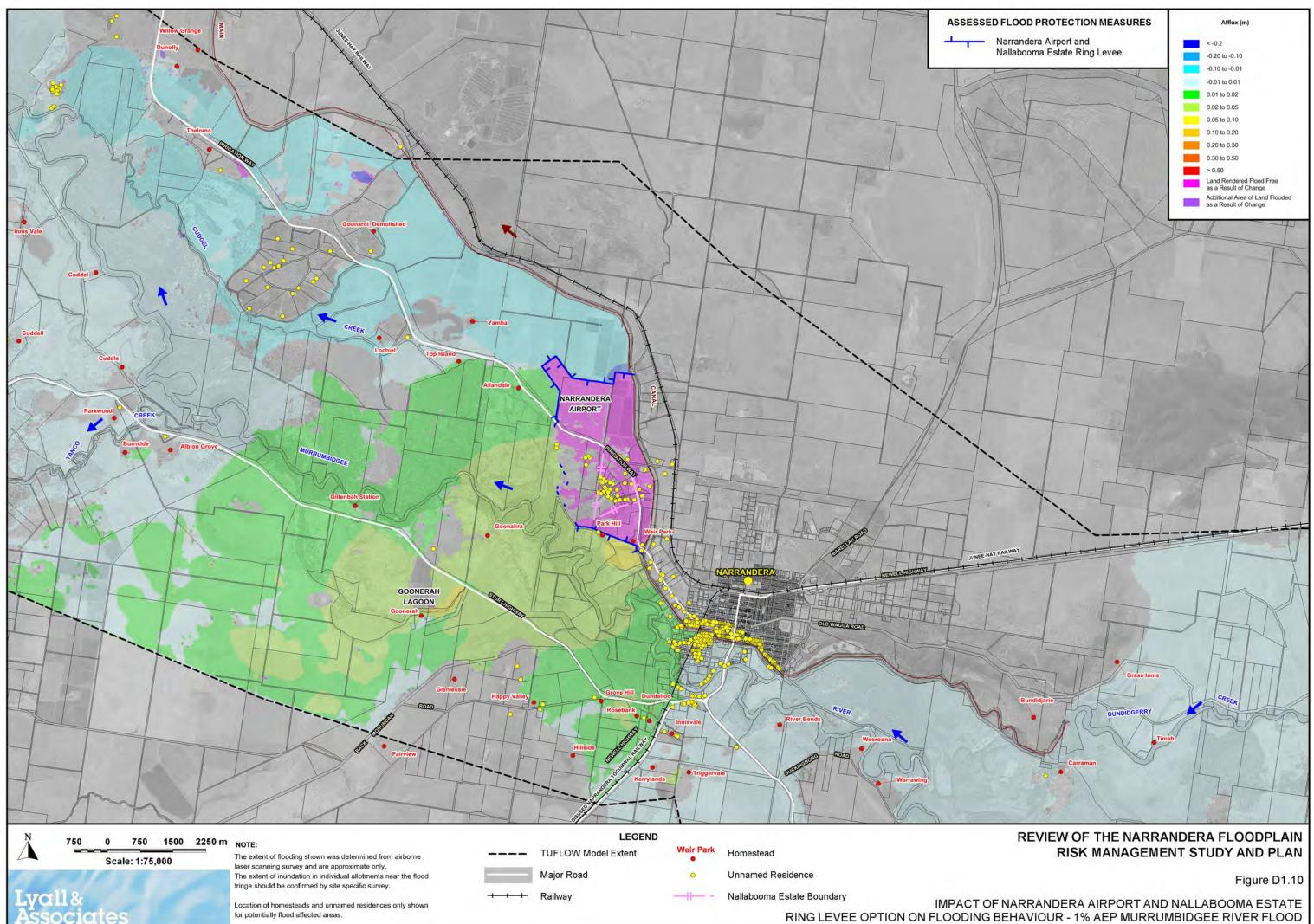
Railway

Nallabooma Estate Boundary

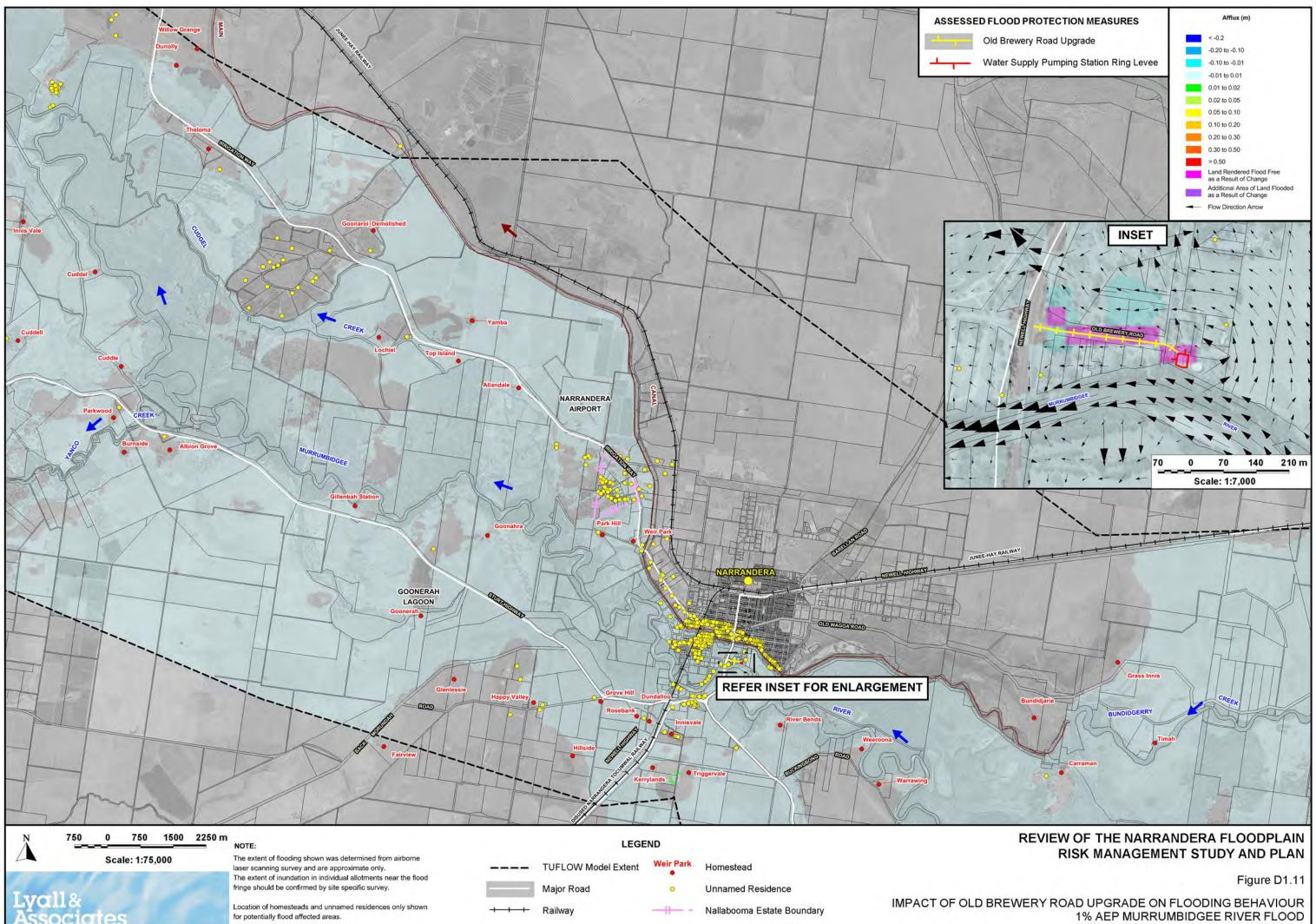
IMPACT OF NARRANDERA AIRPORT LEVEE REPLACEMENT AND IRRIGATION WAY UPGRADE OPTIONS ON FLOODING BEHAVIOUR - 1% AEP MURRUMBIDGEE RIVER FLOOD

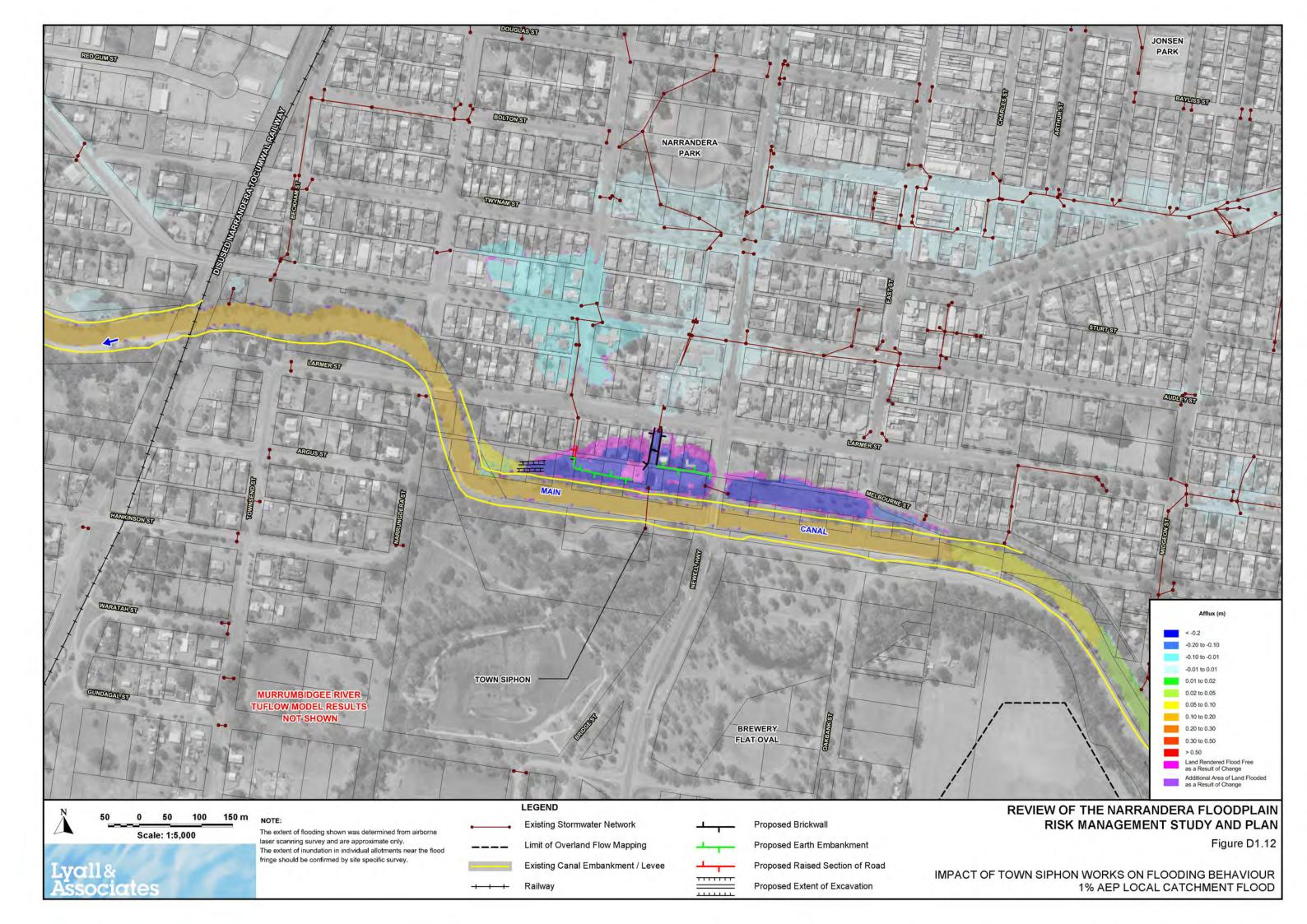


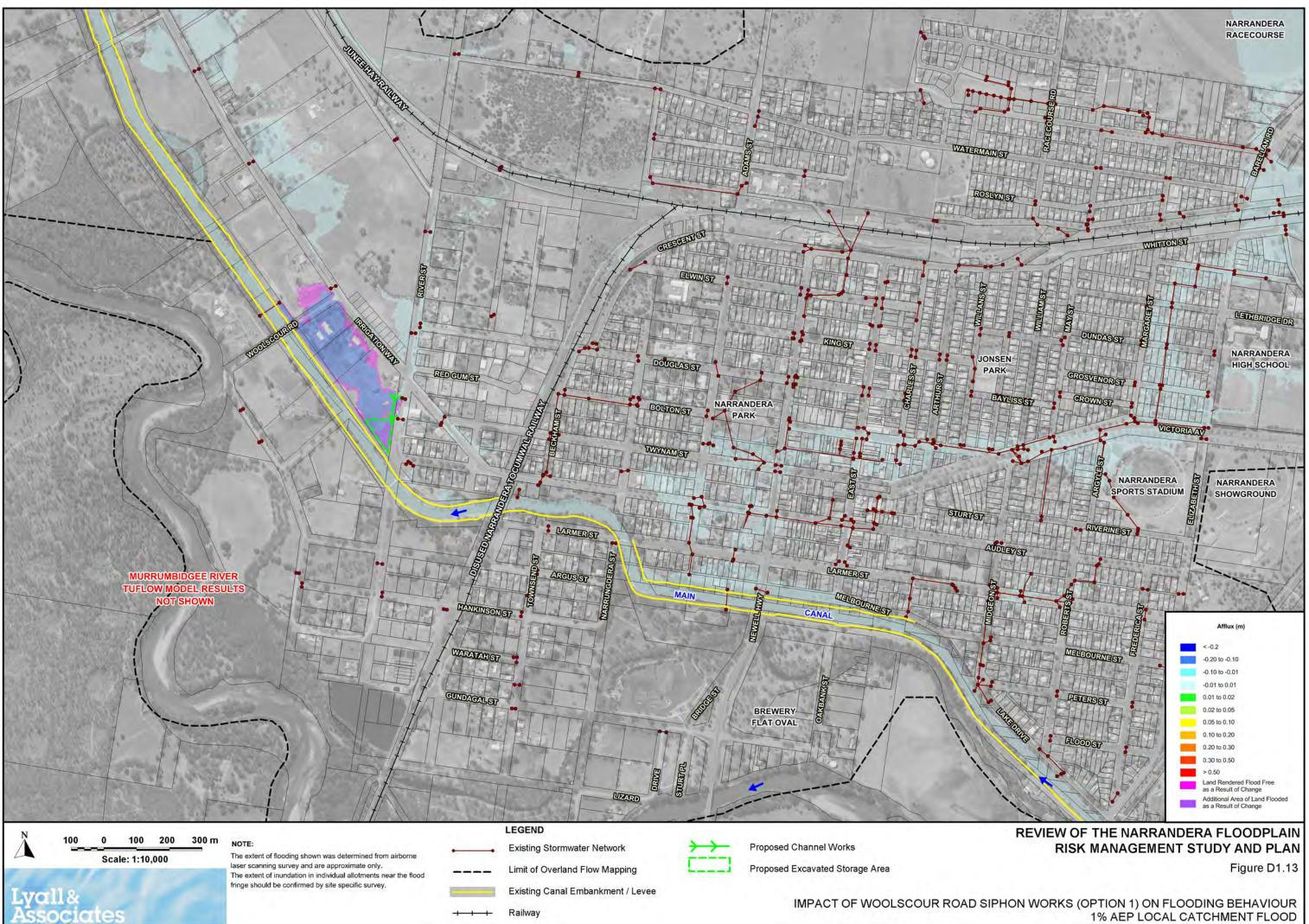


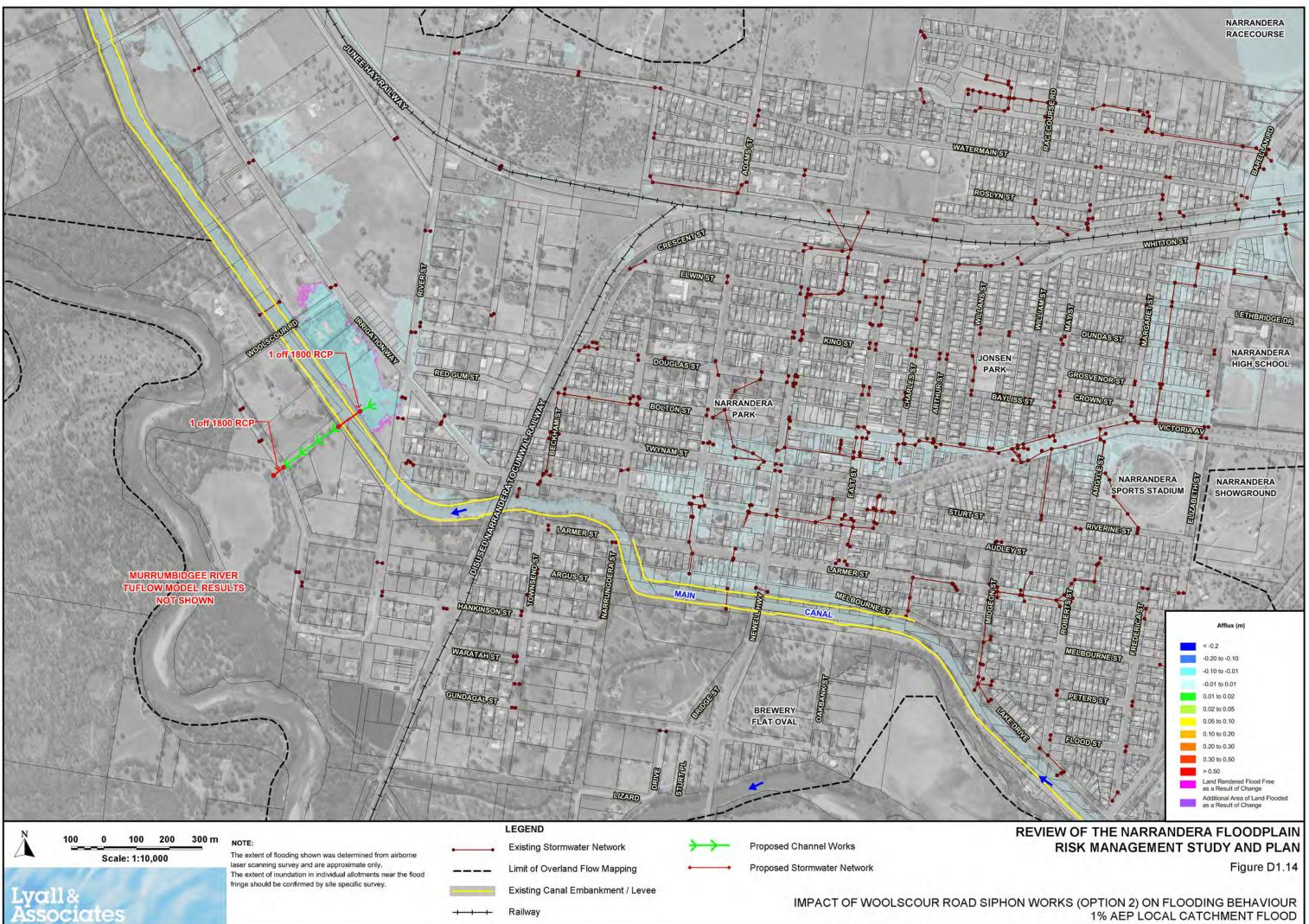


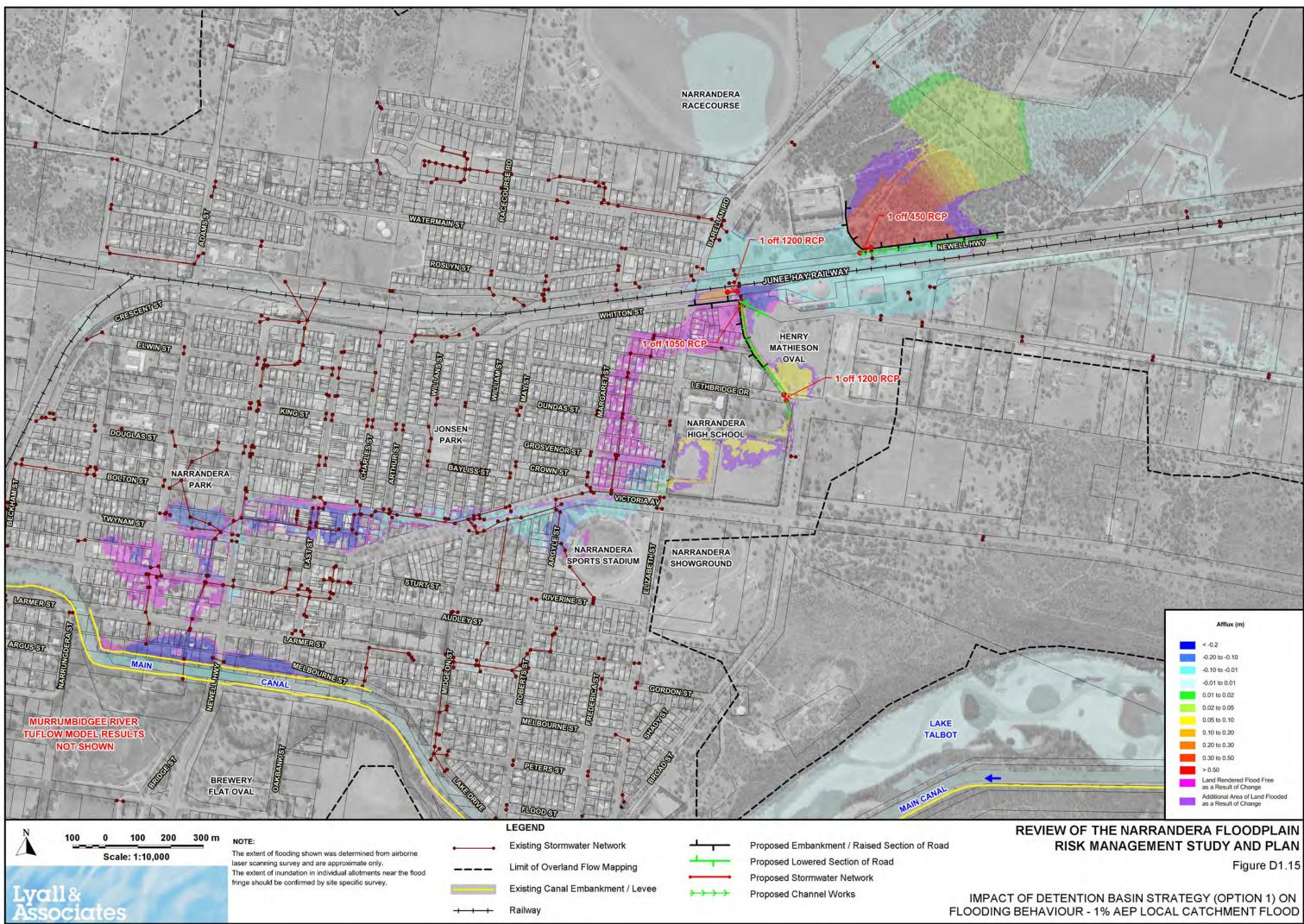
RING LEVEE OPTION ON FLOODING BEHAVIOUR - 1% AEP MURRUMBIDGEE RIVER FLOOD

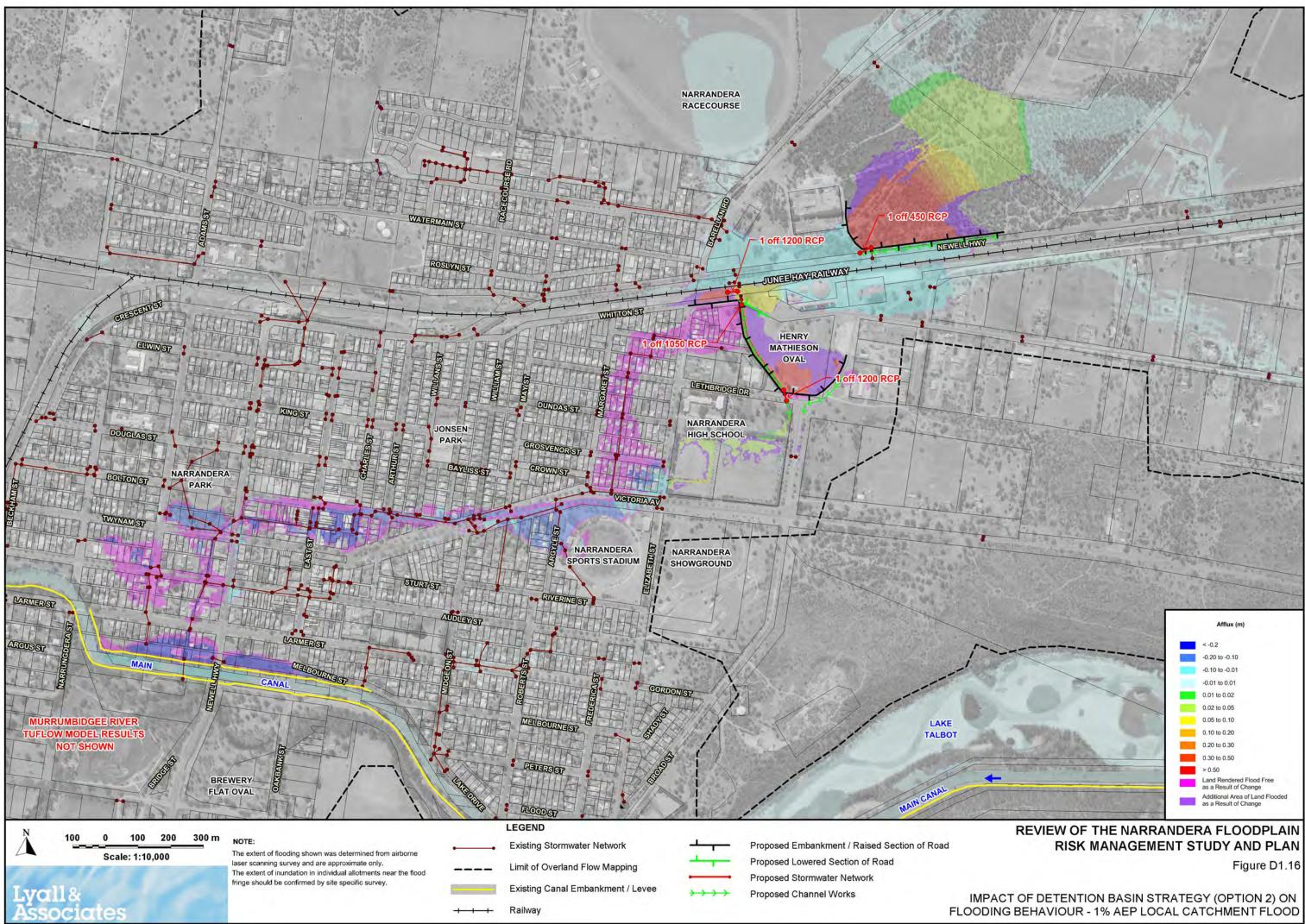


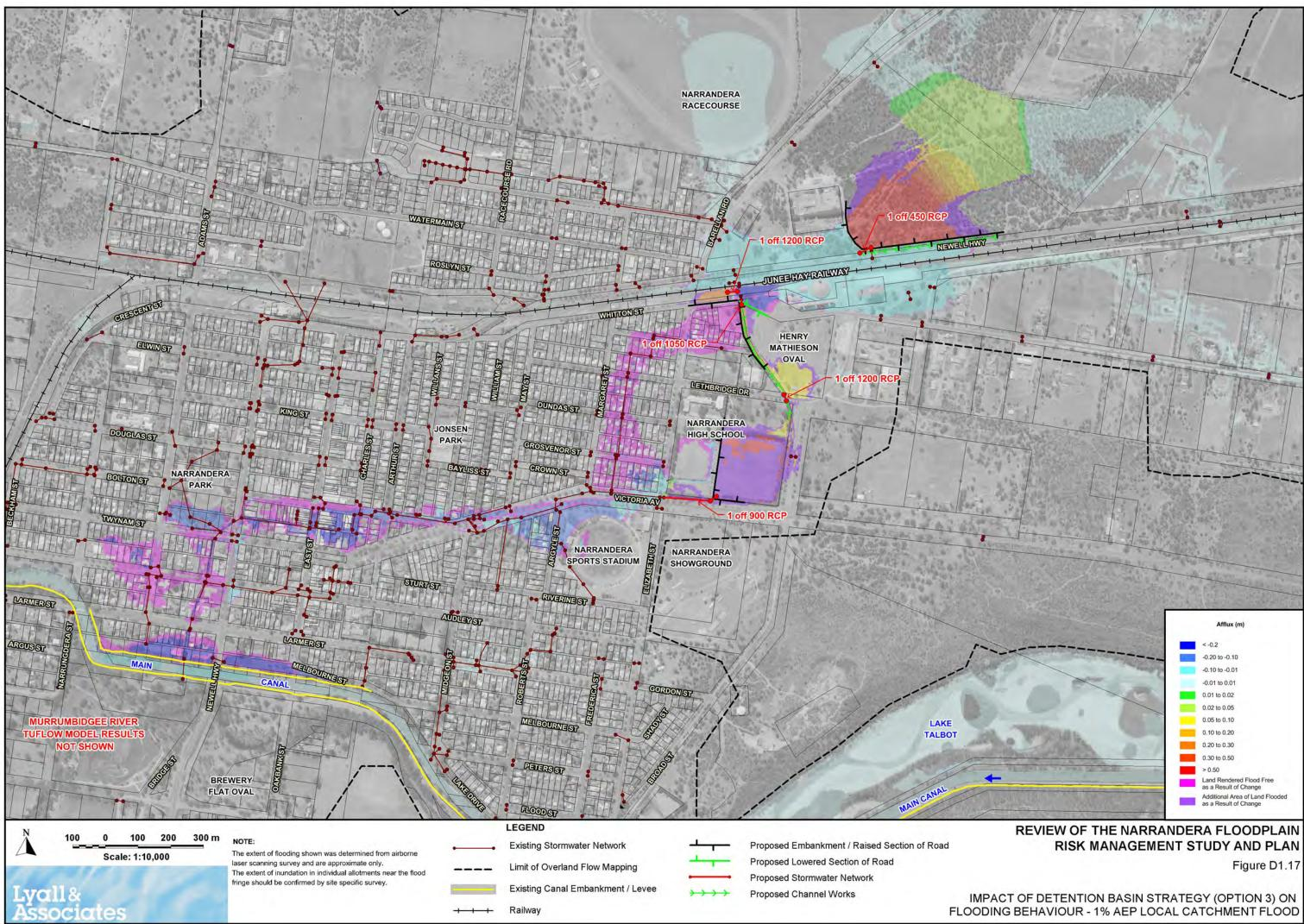


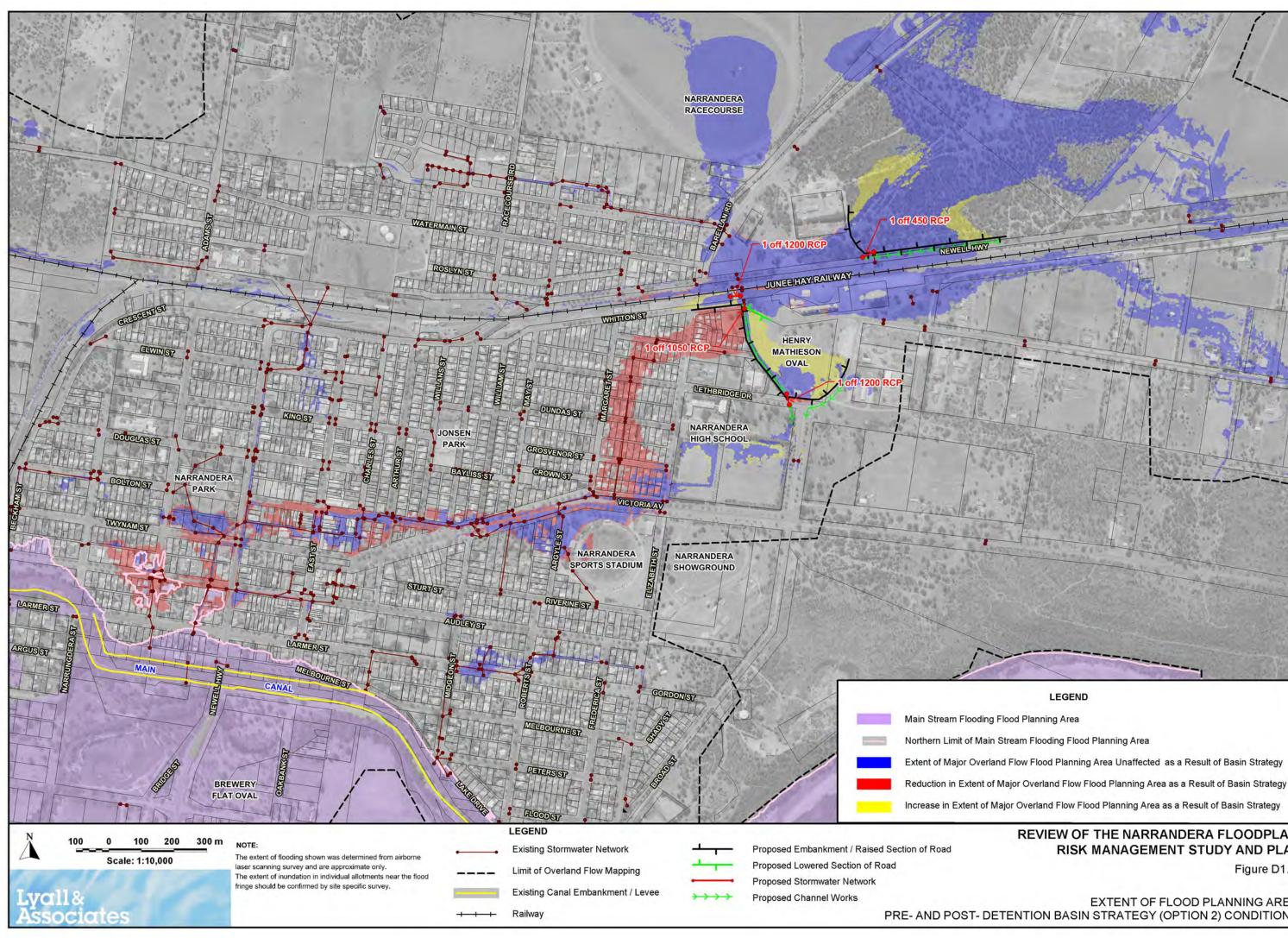












EXTENT OF FLOOD PLANNING AREA PRE- AND POST- DETENTION BASIN STRATEGY (OPTION 2) CONDITIONS

Figure D1.18

Increase in Extent of Major Overland Flow Flood Planning Area as a Result of Basin Strategy

LEGEND

REVIEW OF THE NARRANDERA FLOODPLAIN RISK MANAGEMENT STUDY AND PLAN

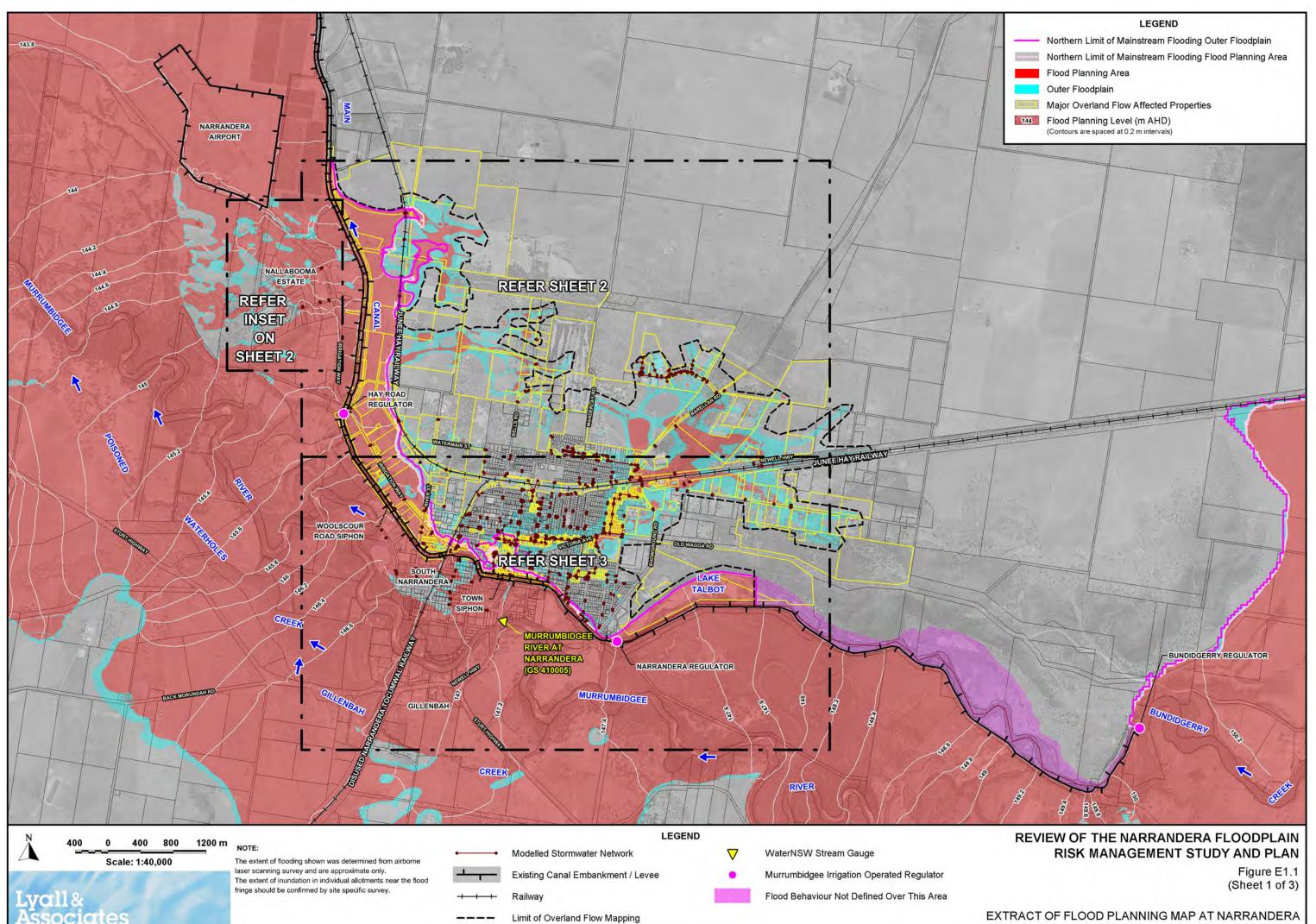
APPENDIX E

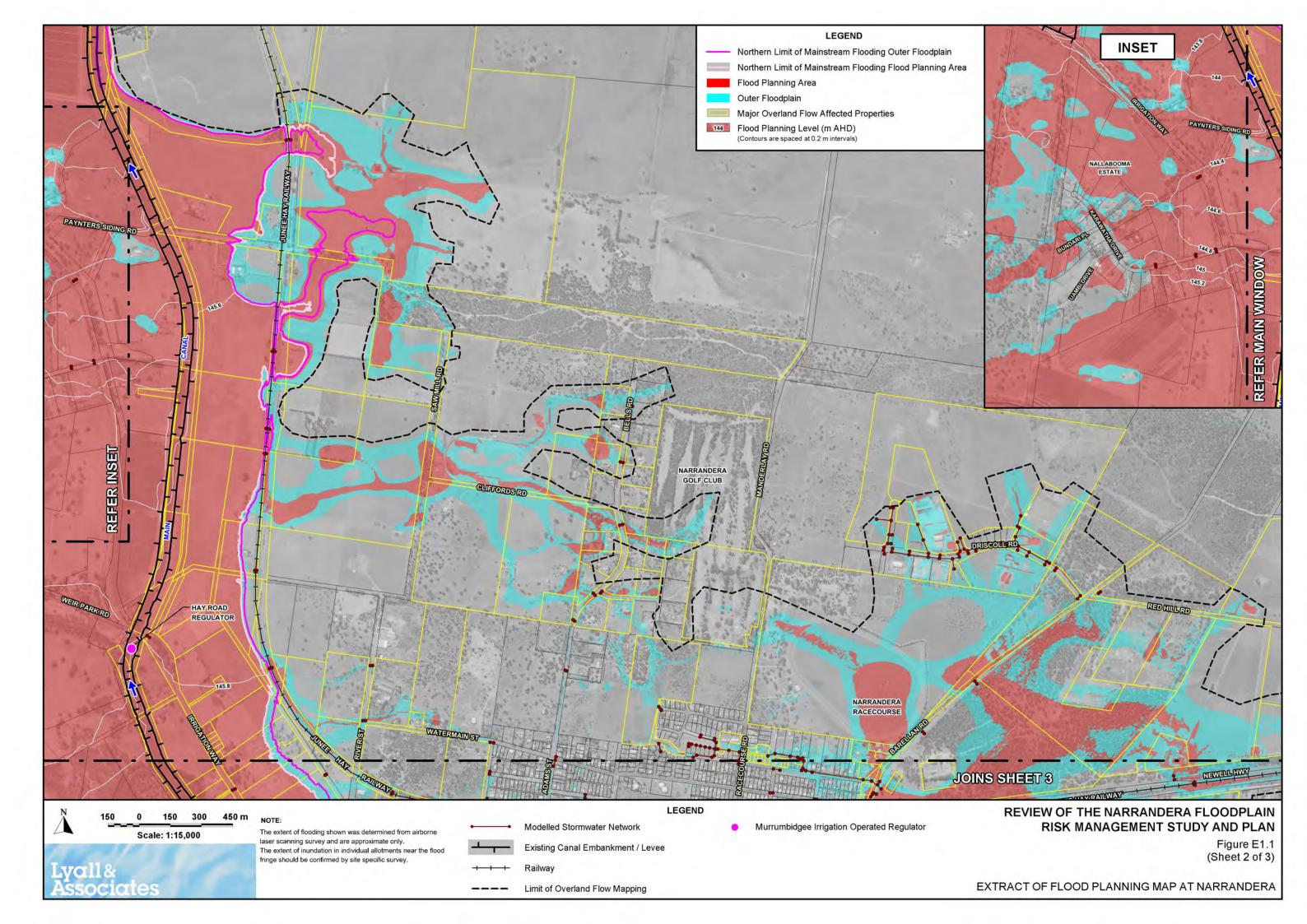
DRAFT FLOOD POLICY

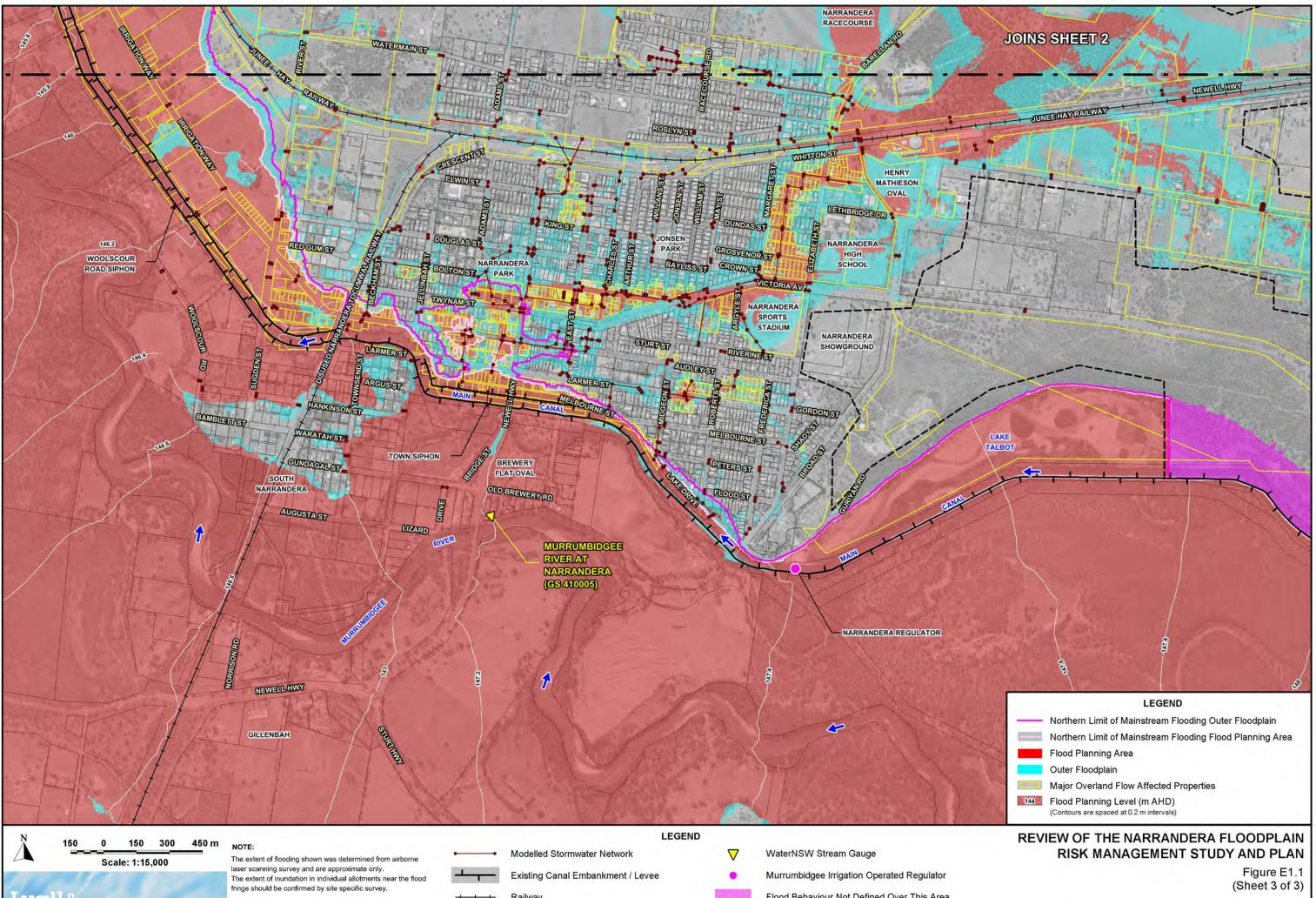
LIST OF FIGURES (APPENDIX E)

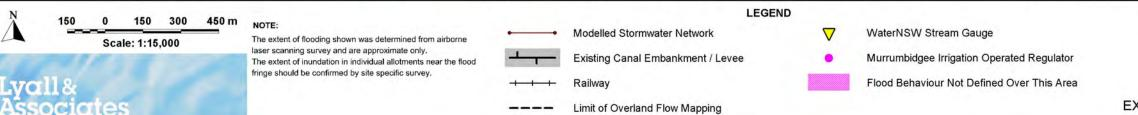
- Extract of Flood Planning Map at Narrandera (3 Sheets) E1.1
- E1.2 Narrandera Development Controls Matrix Map (3 Sheets)
- E1.3 Narrandera Flood Hazard Map (3 Sheets)

Review of the Narrandera Floodplain Risk Management Study and Plan

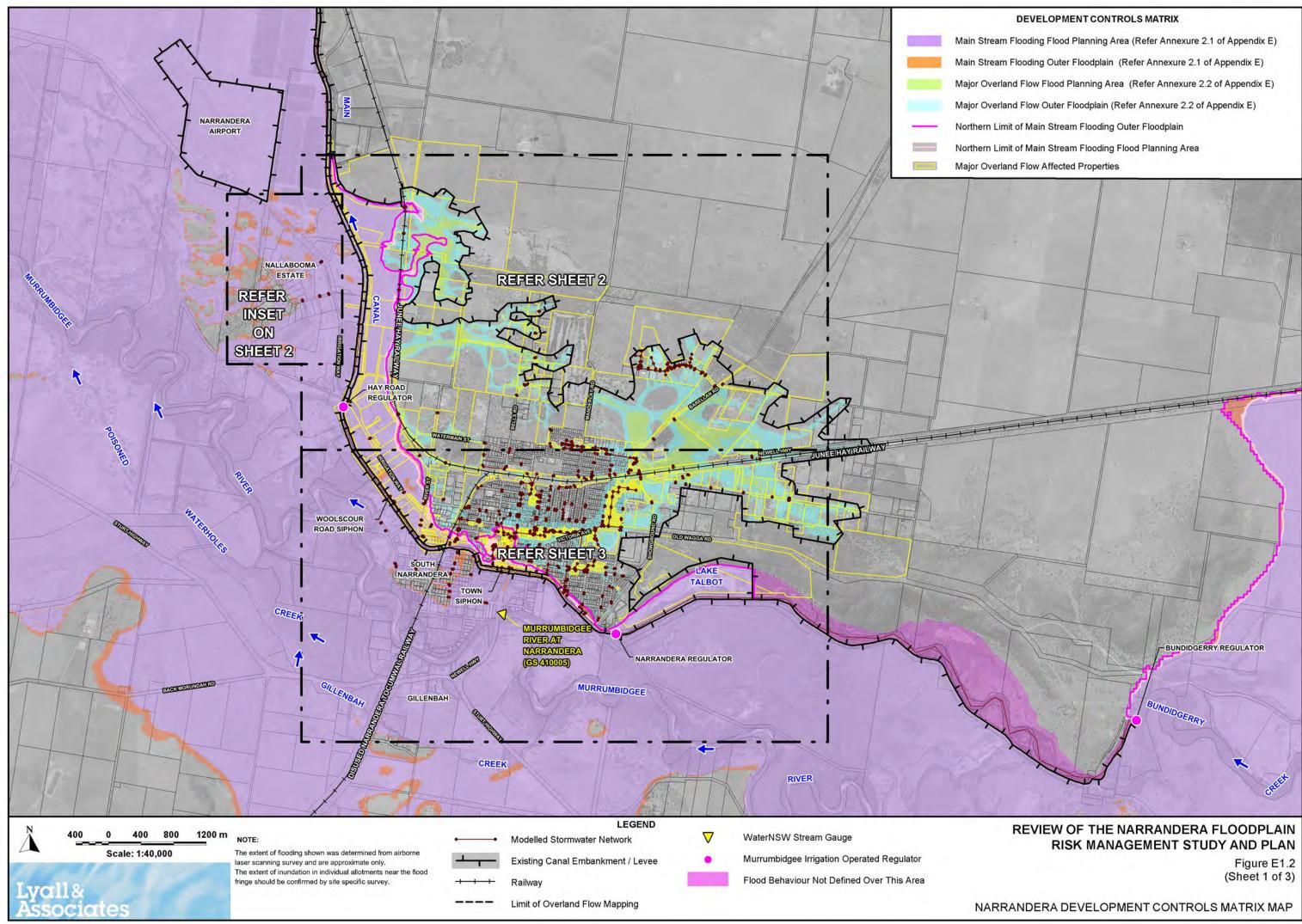


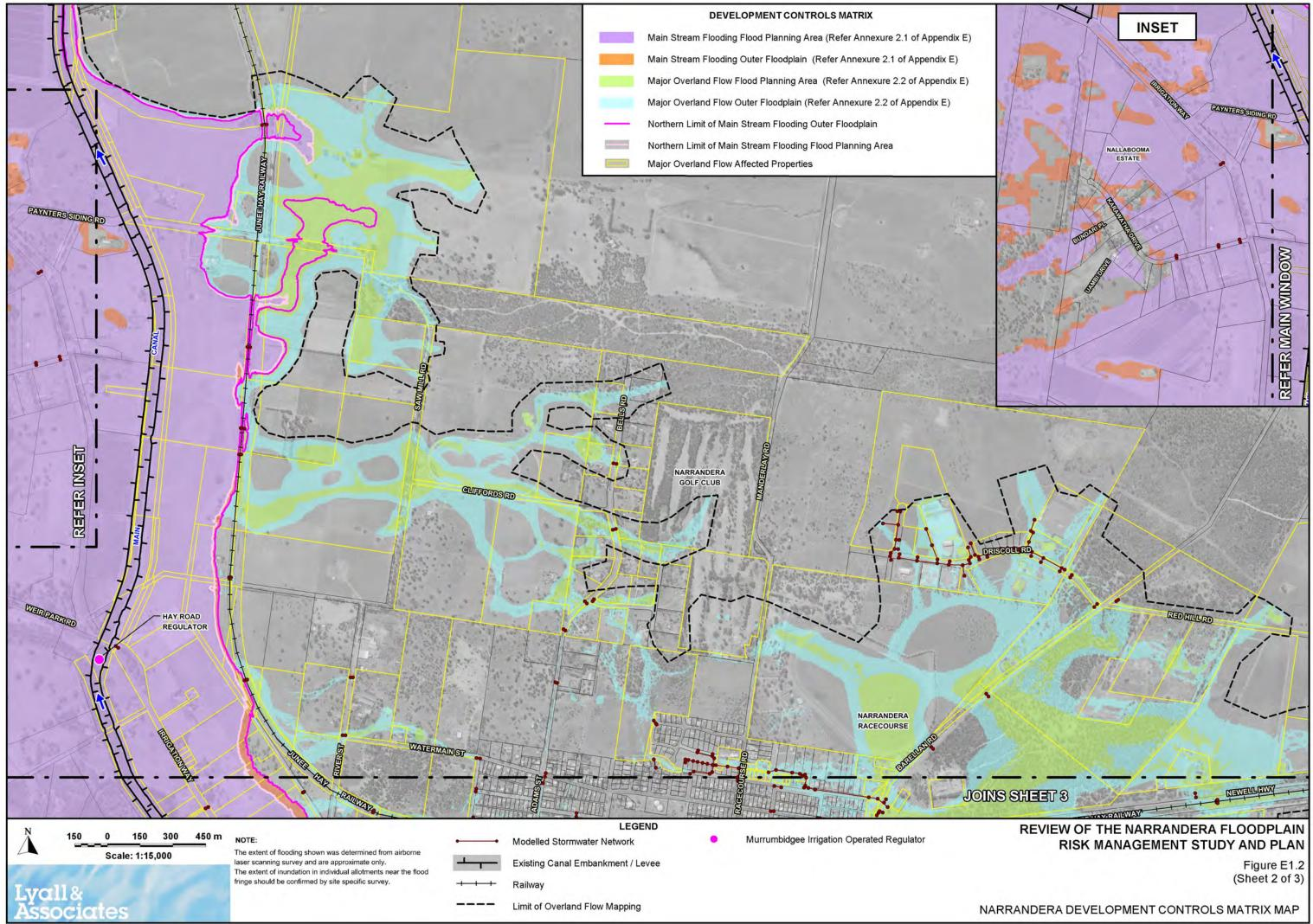


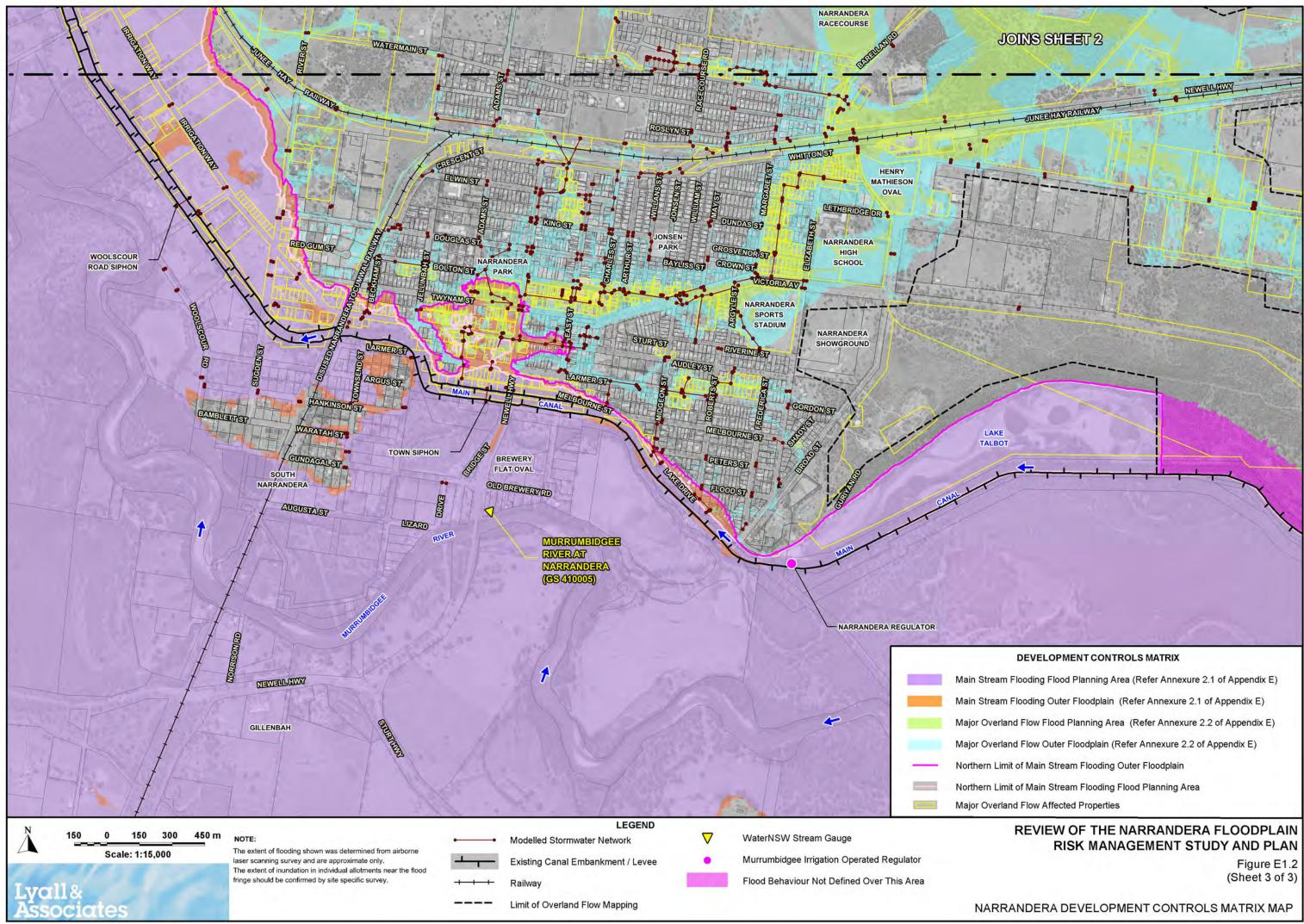


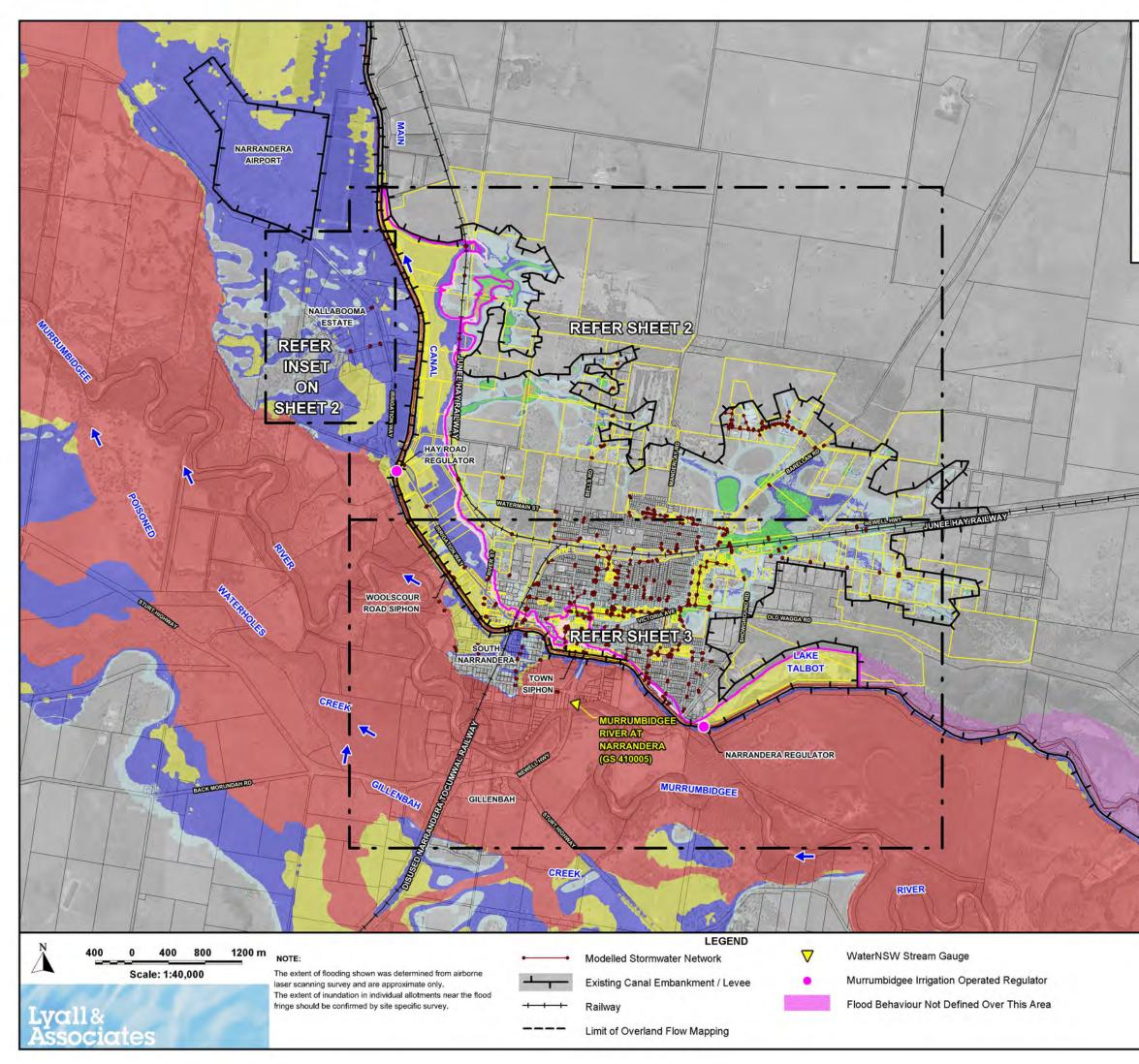


EXTRACT OF FLOOD PLANNING MAP AT NARRANDERA







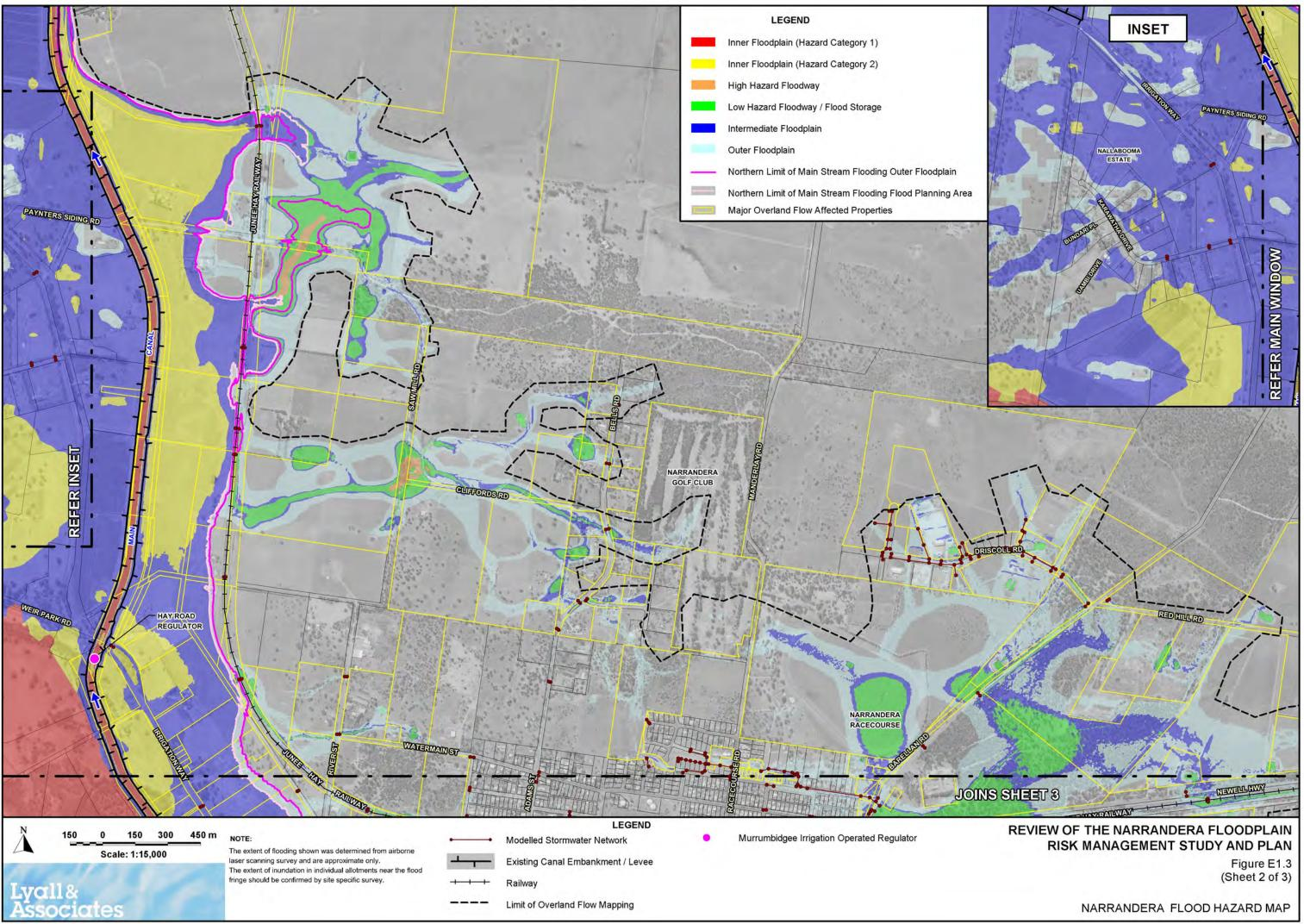


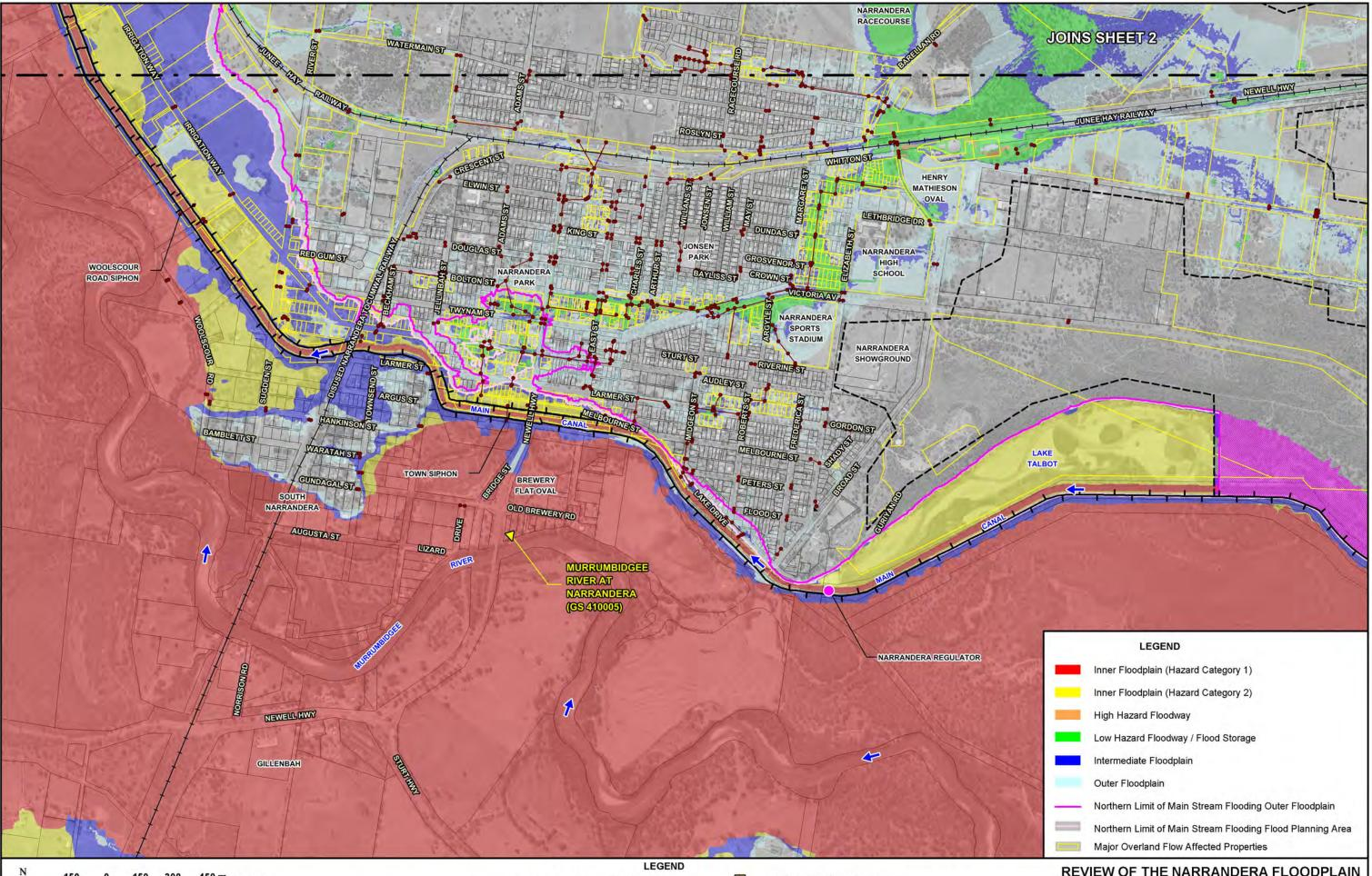
	LEGEND
	Inner Floodplain (Hazard Category 1)
	Inner Floodplain (Hazard Category 2)
	High Hazard Floodway
	Low Hazard Floodway / Flood Storage
	Intermediate Floodplain
	Outer Floodplain
_	Northern Limit of Main Stream Flooding Outer Floodplain
_	Northern Limit of Main Stream Flooding Flood Planning Area
	Major Overland Flow Affected Properties

REVIEW OF THE NARRANDERA FLOODPLAIN RISK MANAGEMENT STUDY AND PLAN Figure E1.3 (Sheet 1 of 3)

NARRANDERA FLOOD HAZARD MAP

- BUNDIDGERRY REGULATOR





150 150 300 450 m 0 Scale: 1:15,000

Lvall&

ocidies

The extent of flooding shown was determined from airborne laser scanning survey and are approximate only. The extent of inundation in individual allotments near the flood fringe should be confirmed by site specific survey.

NOTE:

Modelled Stormwater Network Existing Canal Embankment / Levee Railway ----

Limit of Overland Flow Mapping

WaterNSW Stream Gauge Murrumbidgee Irrigation Operated Regulator

 ∇

Flood Behaviour Not Defined Over This Area

REVIEW OF THE NARRANDERA FLOODPLAIN RISK MANAGEMENT STUDY AND PLAN Figure E1.3

(Sheet 3 of 3)

NARRANDERA FLOOD HAZARD MAP